BAS Correction Part of Ord 2010-09: City of Highfill *for Census only - was already in state map



City: Highfill

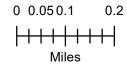
Mayor: Michelle Rieff

Arkansas Code 14-40-101.

Before an entity undertakes an annexation, consolidation, or detachment proceeding under this chapter, the entity shall coordinate with the Arkansas Geographic Information Systems Office for preparation of legal descriptions and digital mapping for the relevant annexation, consolidation, and detachment areas.

The map contained herein, is evidence, the entity has met requirements of Act 914 of 2015



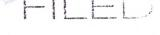






H:\City_Annexations\Cities\Highfill\20180907_BASReject\





2010 APR -5 AM 8: 14

TEMA O'BRILL

CO & PROBATE CLERK

BENTON COUNTY

State of Arkansas **Secretary of State**

Business & Commercial Services 682-3409 Elections 682-5070 682-3407 **Building & Grounds** Communications & Education 683-0057 682-5173 State Capitol Police 682-8032 Business Office 682-3411 Information Technology

Charlie Daniels

Secretary of State

April 2, 2010

The Honorable Tena O'Brien Benton County Clerk 215 East Central, Suite 217 Bentonville, AR 72712-5373

Dear Ms. O'Brien:

The Following Information has been recorded and filed in the Office of the Secretary of

State:

Date: April 2, 2010

County: Benton

Town: Highfill

Annexation:

Incorporation:

Ordinance No. -- 2010-06

County Order No. --- 2009-53

Plat

~X

Election

Island

Ordinance No.

Co. Order No.

Plat

Election

Census Information: The following City or Town has been upgraded or reduced to:

1st Class City -2nd Class City -

Incorporated Town -

I have forwarded this information to the Arkansas Municipal League and the Arkansas Highway and Transportation Department and the Arkansas State Data Center. If you have any further questions please do not hesitate to contact me at 1-800-482-1127 or 682-3451

Sincerely,

Pam Ratliff

Election Services Representative

Suran

Arkansas Secretary of State

BENTON COUNTRY

HIMITIAN STATE OF ARKANSAS HEADMININGEN

TENA O'BRIEN

COUNTY CLERK & VOTER REGISTRAR

215 East Central, Suite 217 Bentonville, AR 72712-5373

PROBATE COURT CLERK
COURTHOUSE, 102 N.E. "A" STREET
BENTONVILLE, AR 72712-5350

March 31, 2010

Honorable Charlie Daniels Secretary of State Room 256 State Capitol Little Rock, AR 72201-1094

Dear Secretary Daniels:

Re:

Tim Long A/K/A Timothy Long Aubrey Long Revocable Trust Dated May 4, 1990 (Harry Long) Town of Highfill Annexation Benton County Court Case No. CC 2009-53

Dear Secretary Daniels:

In accordance with law, I am enclosing a certified copy of each of the following:

- 1. Map (survey and vicinity map) of the area affected
- 2. Order of Annexation entered on January 26, 2010
- 3. Ordinance No.2010-06 adopted March 09, 2010 by the Town of Highfill

Will you please record this annexation on your records and acknowledge receipt of these documents.

Sincerely,

Jena O'Brien

Tena O'Brien

TO/rm Enclosures

BENTON COUNTY

MINIMUM STATE OF ARKANSAS MUMMINIMUM

TENA O'BRIEN

COUNTY CLERK & VOTER REGISTRAR

215 East Central, Suite 217 Bentonville, AR 72712-5373 PROBATE COURT CLERK

COURTHOUSE, 102 N.E. "A" STREET BENTONVILLE, AR 72712-5350

March 31, 2010

Tax Division
Arkansas Public Service Commission
1000 Center Street
2nd Floor - North
Little Rock, AR 72202

Re:

Tim Long A/K/A Timothy Long Aubrey Long Revocable Trust Dated May 4, 1990 (Harry Long) Town of Highfill Annexation Benton County Court Case No. CC# 2009-53

Gentlemen:

As required by law, I am enclosing certified copies of the Order of Annexation, along with a map (survey or vicinity map) and the City's Ordinance, that have been filed in my office regarding the above annexation.

If you need anything further, please let me know.

Sincerely,

Jena O'Brien

Tena O'Brien

TO/rm Enclosures

cc: Bill Moutray

Benton County Assessor

NW Arkansas Regional Planning Commission 1311 Clayton Street Springdale, AR 72762

Benton County 9-1-1 Administration

2010 HAR 31 AM 11: 31

CERTIFICATE

CO & PROBATE (I, Stacy Digby, Town Recorder of the Town of Highfill, Arkansas, do certify that the foregoing pages are a true and correct copy of Ordinance No. 2010-06 adopted at a meeting of the Town Council held at the regular meeting place in the Town at 6:30 p.m., on the 9th day of March, 2010, and that said Ordinance is of record in the records of the Town, now in my possession as Town Recorder.

GIVEN under my hand and seal this 19th day of March, 2010.

Stacy Digby, Town Recorder

(SEAL)

FILED

ORDINANCE NO. 2010-<u>06</u>

2010 MAR 31 AM 11: 31

CITY OF HIGHFILL, BENTON COUNTY, ARKANSAS COUR

AN ORDINANCE ACCEPTING THE ANNEXATION INTO THE TOWN OF HIGHFILL, ARKANSAS, OF CERTAIN LANDS OWNED BY TIM LONG A/K/A TIMOTHY LONG, AUBREY LONG REVOCABLE TRUST DATED MAY 4, 1990 (HARRY LONG), TINA LONG, TRUSTEE, CONTIGUOUS TO AND ADJOINING THE TOWN, AND MAKING SAME A PART OF THE TOWN OF HIGHFILL, BENTON COUNTY, ARKANSAS.

WHEREAS, a Petition for Annexation was filed on December 17, 2009, and an Amended Petition for Annexation was filed on January 26, 2010, both with the County Clerk of Benton County, Arkansas, by Tim Long a/k/a Timothy Long, Aubrey Long Revocable Trust dated May 4, 1990 (Harry Long), Tina Long, Trustee, as the owners of the hereinafter described lands, praying that said territory be annexed into, and made a part of the Town of Highfill, Arkansas; and,

WHEREAS, on January 26, 2010, the County Court of Benton County, Arkansas, found that the petition was signed by a majority of the real estate owners in said territory; that said territory was contiguous and adjoining the presenting corporate limits of the Town of Highfill, Arkansas; that an accurate plat or map of said territory had been filed with and made a part of said petition; that proper notice had been given for the time and in the manner prescribed by law, and that all things pertaining thereto had been done in the manner prescribed by law, and that said lands and territory should be annexed to and made a part of the Town of Highfill, Arkansas, subject to the acceptance of same by the Town Council of said Town at the proper time, as provided by law; and

WHEREAS, the time fixed by law for appealing from the Decree of Annexation made by the Benton County Court has expired and no appeal has been taken from said Order.

NOW THEREFORE, BE IT ENACTED, by the Town Council of the Town of Highfill, as follows:

Section 1. The following described lands and territory contiguous to and adjoining the Town of Highfill, Arkansas, be, and the same is hereby accepted as part of and annexed into and made a part of the Town of Highfill, Arkansas, to-wit:

The SW1/4 of the NW1/4 of Section 35, Township 19 North, Range 32 West, except five acres out of the SE corner thereof, said five acres being 40 rods East and West by 20 rods North and South, subject to easements of record.

MAR 1 9 2010
TOWN OF HIGHFILL

2010 MAR 31 AM 11: 31

And

TEMA O'BR CO & PROBATE

The South 20 acres (S1/2) of the NE1/4 of the NE1/4 of Section 34, Township 19 North, Range 32 West, Benton County, Arkansas, subject to easements of record.

And also

Three and one-half acres in the NE corner of the SE1/4 of the NE1/4 described as follows: Beginning 197 feet South of the NE corner of said 40 acres; thence North 197 feet to the NE corner thereof; thence West 540 ½ feet; thence South 397 feet or the south side of Aubrey Long Road, thence Northeast along the south boundary of Aubrey Long Road approximately 575 feet to the place of beginning, all in Section 34, Township 19 North, Range 32 West, Benton County, Arkansas.

And also

The S1/2 of the S1/2 of the SW1/4 of the SW1/4 of Section 26, and the NW1/4 of the NW1/4 of Section 35, Township 19 North, Range 32 West, Benton County, Arkansas, subject to easements of record.

Section 2. A certified copy of this Ordinance shall be transmitted to the Benton County Clerk for transmittal to the Arkansas Secretary of State, as provided by Arkansas Code Annotated § 14-40-605.

Section 3. This Ordinance shall become effective immediately upon its passage, authentication and publication, as provided by law.

PASSED AND APPROVED this 9th day of March, 2010.

APPROVED:

Chris Holland, Mayor

ATTEST:

Stacy Digby Fown Recorde

(SEAL)

MAR 1 9 2010 TOWN OF HIGHFILL

Page 2 of 2

IN THE COUNTY COURT OF BENTON COUNTY, ARKANSAS

IN THE MATTER OF ANNEXING TO THE TOWN OF HIGHFILL, ARKANSAS CERTAIN PROPERTY CONTIGUOUS TO SAID TOWN OF BENTON COUNTY, **ARKANSAS**

CASE NO. *CC 2009*

TIM LONG A/K/A TIMOTHY LONG

AUBREY LONG REVOCABLE TRUST DATED MAY 4, 1990 (HARRY LONG)

TINA LONG, TRUSTEE

PETITIONERS


DECREE OF ANNEXATION

On this day of January, 2010, a day of the regular term of the County Court of Benton County, Arkansas, there is presented to the court by the petitioners, a Petition for annexation of certain territory, hereinafter more particularly described, to the Town of Highfill, Arkansas, and the court being fully advised of the facts and the law, doth hereby find, judge and decree as follows:

- 1. The Court finds that the Petition for Annexation was filed in the office of the Clerk of this Court more than thirty (30) days prior to this date.
- 2. The Court doth find that a majority of the total number of real estate owners in the area affected by the Petition has signed said Petition and that such majority owns more than one-half of the acreage affected.
- 3. The Court further finds that the territory sought to be annexed was accurately described in said Petition, or as amended, and that said territory is contiguous to the boundaries of the Town of Highfill, Arkansas.
- 4. The Court further finds that attached to and made a part of said Petition is an accurate map of the territory sought to be annexed to the Town of Highfill, Arkansas.
- 5. The Court further finds that the prayer of the Petition is right and proper.

WHEREFORE, THE COURT DOTH HEREBY ORDER, JUDGE AND DECREE that the following described territory be and the same is hereby annexed and made a part of the Town of Highfill, Arkansas, to-wit:

2010 0313



SEE ATTACHED "SCHEDULE A"

CO. O PRODUTE CLERK BELITON LOWITY ARK

THE COURT DOTH FURTHER ORDER that this Order be delivered to the County Clerk for the same to be properly recorded upon the records of Benton County, Arkansas, and the Clerk, after properly recording and filing the same, prepare transcripts and deliver one of the certified transcripts to the Town of Highfill, Arkansas, one copy to the Secretary of State, and one copy to the Director of the Tax Division of the Arkansas Public Service Commission.

County Judge, David Bisbee

MAR 1 9 2010
TOWN OF HIGHFILL

STATE OF ARKANSAS)

CERTIFICATE OF CLERK
COUNTY OF BENTON

I, TENA O'BRIEN. Clerk of the County and Probate Counts
in and for the County and State aforesaid, do hereby certify
that this instrument of writing is a true and complete copy,
and the same appears of record in County County

Book 2010 Page 0313 being on file in my said office.

I have hereunto set my hand and official seal this

day of TANARY 20 00

TENA O'BRIEN, Clerk
Benton County Arkansas

By

And

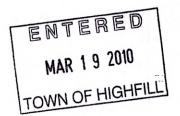
The South 20 acres (S1/2) of the NE1/4 of the NE1/4 of Section 34, Township 19 North, Range 32 West, Benton County, Arkansas, subject to easements of record.

And also

Three and one-half acres in the NE corner of the SE1/4 of the NE1/4 described as follows: Beginning 197 feet South of the NE corner of said 40 acres; thence North 197 feet to the NE corner thereof; thence West 540 ½ feet; thence South 397 feet or the south side of Aubrey Long Road, thence Northeast along the south boundary of Aubrey Long Road approximately 575 feet to place of beginning, all in Section 34, Township 19 North, Range 32 West, Benton County, Arkansas.

And also

The S1/2 of the SW1/4 of the SW1/4 of Section 26, and the NW1/4 of the NW1/4 of Section 35, Township 19 North, Range 32 West, Benton County, Arkansas, subject to easements of record.



2010 JAN 26 AN IO: 17

CERTICATE OF PUBLICATION solemnly swear I am an Advertising Representative for the Arkansas Democrat Gazette, and I do solemnly swear that annexed advertisement _____issue(s) of the: published in The Herald-Leader (A twice-weekly newpaper) Gentry Courier-Journal (A weekly newspaper) Decatur Herald (A weekly newspaper) Gravette News Herald (A weekly newspaper) **Neighbor Shopper** Rogers Hometown News (A weekly newspaper) Weekly Vista (A weekly newspaper) Pea Ridge Times (A weekley newspaper) of general and bona fide circulation in Benton County, Arkansas. 1st publication Ob day of January ,20/0 2nd publication B day of January 2rd publication 20 day of January 4th publication____day of Charges \$ 480. 60 Ad# 596 44223 Signed: framanson. Sworn to and subscribed before me this 20th day of anuary **DENISE MATULIS** MY COMMISSION # 12362707 EXPIRES: September 25, 2017 Signature - Notary Public Benton County

IN THE COUNTY COURT OF BEN-ON COUNTY, ARKANSAS IN THE MATTER OF ANNEXING TO

CERTAIN PROPERTY CONTIGU OUS TO SAID TOWN OF BENTOI COUNTY, ARKANSAS

CASE NO. 2009-53 TIM LONG AKVA TIMOTHY LONG AUBREY, LONG REVOCABL

TRUST
DATED MAY 4 4990 (HARRY
LONG)

PETITIONERS

NOTICE OF HEARING

Notice is hereby given that ther has been filed in the County Clerk to Benton Gounty, Arkansas, the Petition of TIM LONG, AVXA TIMOTH LONG, AUBREY LONG REVOCABLI TRUST DATED MAY 4, 1990 (HARR) LONG) and TINA LONG, TRUSTE asking for annexation to the Town or Hightill of the following describe lands situate in Berton County, Arkansas, and continuous to said town.

SEE ATTACHED SCHEDULE A"
A field obsaid land proposed for an
nexation is on the with said Pertition is
the Office of the Clericol said Cour
and the undersigned has been name
by the pertitioners as the person au
thorized to act forthern.

The Court has fixed the 28th day o January, 2010 at 10:00 a.m. as the date for a hearing on said Petition to be held at the County Judge's Office County Administration Building, 21! East Central Avenue, Beitonville, A kansas. All Interested persons desiring to be heard are now notified to be present at said Court at the time and date so fixed.

Dy Caccia Elliott A

ICOUPOUE A

Schizotet A The SWI/4 of Section 35, Township 19 North, Range 32 West, except live acres out of the SE comer thereof, said five acres being 40 rods East and West by 20 rods North and South, subject to easements of records.

The South 20 acres (\$1/2) of th NE1/4 of the NE1/4 of Section 3. Township 19 North, Range 32 Wes Benton County, Arkansas, subject easements of record.

And also
Three and one half acres in the NE
corner of the SE1/4 of the NE1/4 de
scribed as follows: Beginning 197/eet
South of the NE corner of said 40
acres; thence North 197/eet to the
NE corner thereof; thence West 540
feet; thence South 397/eet of the
south spide of Aubtey Long Road
thence Northeast along the south
boundary of Albrey Long Road ap
proximately 515 feet to place of be
ginning, all nS*
North, Rang
st, Benton

ILED

2010 JAN 26 AH 9: 28

TO & PROBATE CLERK BENTON COUNTY, AR

ENTERED
MAR 1 9 2010
TOWN OF HIGHFILI

IN THE COUNTY COURT OF BENTON COUNTY, ARKANSAS

IN THE MATTER OF ANNEXING TO THE TOWN OF HIGHFILL, ARKANSAS CERTAIN PROPERTY CONTIGUOUS TO SAID TOWN OF BENTON COUNTY, ARKANSAS

CASE NO. 2009-53

TIM LONG A/K/A TIMOTHY LONG

AUBREY LONG REVOCABLE TRUST DATED MAY 4, 1990 (HARRY LONG)

TINA LONG, TRUSTEE

PETITIONERS

AMENDED PETITION FOR ANNEXATION

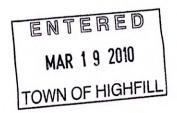
Come now the undersigned petitioners, and state as follows:

1. That we, as property owners of the following described area, do hereby petition the County Court of Benton County, Arkansas, to annex the following lands to the Town of Highfill:

See attached "Schedule A"

- 2. We further state that this petition is signed by a majority of the real estate owners owning more than one-half of the acreage in said area.
- 3. We do further by this petition appoint Cassie Elliott to act on behalf of the petitioners herein in presenting this matter to the court.
- 4. That said property described herein is contiguous to and adjoining the present city limits of the Town of Highfill, as shown by the attached map.
- 5. That the petitioners request that the Court set a date for the hearing on this matter, and upon final hearing, the Court enter an Order granting this Petition and annexing the territory described herein.

WHEREFORE, petitioners pray that the lands described herein be annexed to the Town of Highfill; and that the Court set a date for hearing on the annexing the territory described herein to said Town.



"AMENDED SCHEDULE A"

The SW1/4 of the NW1/4 of Section 35, Township 19 North, Range 32 West, except five acres out of the SE corner thereof, said five acres being 40 rods East and West by 20 rods. North and South, subject to easements of records.

And

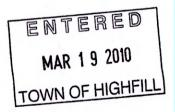
The South 20 acres (S1/2) of the NE1/4 of the NE1/4 of Section 34, Township 19 North, Range 32 West, Benton County, Arkansas, subject to easements of record.

And also

Three and one-half acres in the NE corner of the SE1/4 of the NE1/4 described as follows: Beginning 197 feet South of the NE corner of said 40 acres; thence North 197 feet to the NE corner thereof; thence West 540 ½ feet; thence South 397 feet or the south side of Aubrey Long Road, thence Northeast along the south boundary of Aubrey Long Road approximately 575 feet to place of beginning, all in Section 34, Township 19 North, Range 32 West, Benton County, Arkansas.

And also

The S1/2 of the S1/2 of the SW1/4 of the SW1/4 of Section 26, and the NW1/4 of the NW1/4 of Section 35, Township 19 North, Range 32 West, Benton County, Arkansas, subject to easements of record.



FILED

AM 10: 59

IN THE COUNTY COURT OF BENTON COUNTY, ARKANSAS

IN THE MATTER OF ANNEXING TO THE TOWN OF HIGHFILL, ARKANSAS CERTAIN PROPERTY CONTIGUOUS TO SAID TOWN OF BENTON COUNTY, ARKANSAS

jena u Lkild PROBATE CLERK CASE NO. 2001 (19.20UH) Y. ARK

TIM LONG A/K/A TIMOTHY LONG

AUBREY LONG REVOCABLE TRUST DATED MAY 4, 1990 (HARRY LONG)

TINA LONG, TRUSTEE

PETITIONERS

ORDER FOR HEARING

A petition of real estate owners desiring the annexation of certain territory to the Town of Highfill, Arkansas, more particularly described therein, has been filed on the 22 moday of December, 2009.

The Court does hereby fix the Athernoon day of Annuary, 200%, at 10:00 clock m. as the date and time for hearing on said Petition. Said hearing to be held in the office of the County Judge, County Administration Building, 215 East Central Avenue, Bentonville, Arkansas.

The Court further orders that the Petitioner or Cassie Elliott, the agent named by the Petitioners, shall give notice of such hearing as provided by law.

It is so ordered on this 22 day of Vecenber, 2009.

County Judge, David Bisbee

MAR 1 9 2010
TOWN OF HIGHFILL

IN THE COUNTY COURT OF BENTON COUNTY, ARKANSAS

IN THE MATTER OF ANNEXING TO THE TOWN OF HIGHFILL, ARKANSAS CERTAIN PROPERTY CONTIGUOUS TO SAID TOWN OF BENTON COUNTY, ARKANSAS

CASE NO. 2009.53

2009 DEC 17 AM 11: 2

TIM LONG A/K/A TIMOTHY LONG

AUBREY LONG REVOCABLE TRUST DATED MAY 4, 1990 (HARRY LONG)

TINA LONG, TRUSTEE

PETITIONERS

PETITION FOR ANNEXATION


Come now the undersigned petitioners, and state as follows:

1. That we, as property owners of the following described area, do hereby petition the County Court of Benton County, Arkansas, to annex the following lands to the Town of Highfill:

See attached "Schedule A"

- 2. We further state that this petition is signed by a majority of the real estate owners owning more than one-half of the acreage in said area.
- 3. We do further by this petition appoint Cassie Elliott to act on behalf of the petitioners herein in presenting this matter to the court.
- 4. That said property described herein is contiguous to and adjoining the present city limits of the Town of Highfill, as shown by the attached map.
- 5. That the petitioners request that the Court set a date for the hearing on this matter, and upon final hearing, the Court enter an Order granting this Petition and annexing the territory described herein.

WHEREFORE, petitioners pray that the lands described herein be annexed to the Town of Highfill; and that the Court set a date for hearing on the annexing the territory described herein to said Town.



Tim Long a/k/a Pimothy Long

Tima Long, Trustee

Cassie Elliott, Agent

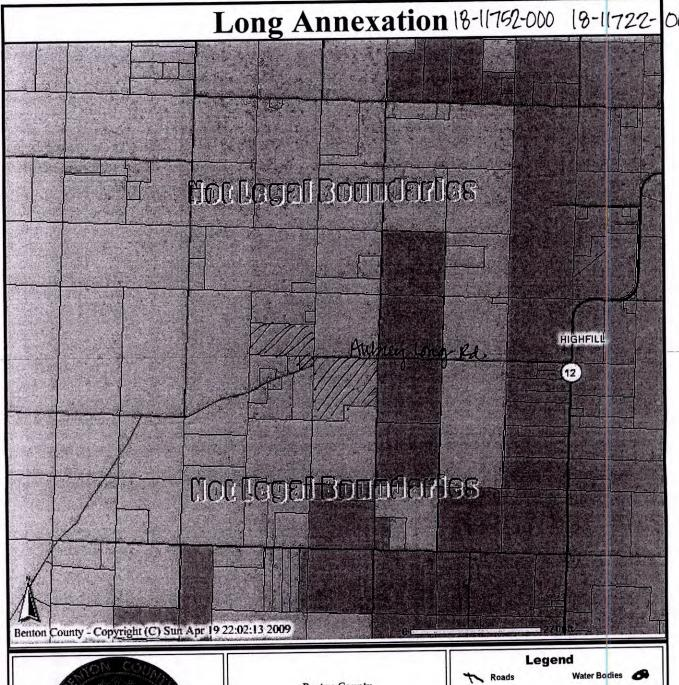
Aubrey Long Revocable Trust dated May 4, 1990 (Harry Long)

ENTERED

MAR 1 9 2010

TOWN OF HIGHFILL

18-11722-003





Benton County 215 E Central Ave. Bentonville, AR 72712 http://gis.co.benton.ar.us/ (479) 271-1749 x263

	end	Leg	
0	Water Bodies	Roads	*
	Parcels	Railroads	~00000
000000	Subdivisions	Streams	K
	Cities	Contours	K#61
#	Sections	Locations	

DISCLAIMER: This information has been developed from the best available sources. No guarantee of accuracy is granted, nor is any responsibility for reliance thereon assumed. In no event shall the County be liable for direct, indirect, incidental, consequential or special damages of any kind, including, but not limited to, loss of anticipated profits or benefits arising out of use of or reliance on the data. The map is considered a graphical representation only. The County is in no way responsible for or liable for any misrepresentation or re-use of this information. No guarantee, expressed or implied, is made by the County regarding the use of this map. Distribution of this map is intended for information purposes and should not be considered authoritative for engineering, legal and other site-specific

PROPRIETARY INFORMATION: Any resale of this information is prohibited, except in accordance with a licensing agreement

MAR 1 9 2010

TOWN OF HIGHFILL

02120848

FILED FOR RECORD

At 2:06 O'Clock p M

JUL 1 0 2002

FIDUCIARY DEED

KNOW ALL MEN BY THESE PRESENTS:

SUE HODGES Clerk and Recorder BENTON COUNTY, AR

That ARVEST TRUST COMPANY, N.A., TRUSTEE OF THE AUBREY LONG REVOCABLE TRUST DATED MAY 4, 1990, hereinafter called GRANTOR, for valuable consideration in hand paid by TIMOTHY LONG, the receipt of which is hereby acknowledged, does hereby grant, bargain, sell, and convey unto TIMOTHY LONG, hereinafter called GRANTEE, and unto his heirs and assigns forever, all of Grantors' right, title and interest in and to the following lands lying in Benton County, Arkansas, to-wit:

Three and one-half (3½) acres in the NE Corner of the SE¼ of the NE¼ described as follows: Beginning 197 feet South of the NE Corner of said 40 acres, thence North 197 feet to the NE Corner thereof, thence West 540½ feet, thence South 397 feet, thence Northeast 575 feet to place of beginning, all in Section 34, Township 19 North, Range 32 West; LESS AND EXCEPT the West 250 feet thereof, subject to reservation of water well access easement.

Grantor retains an access and use easement for the water well located on the above-described property, this easement running to the benefit of that property contained in the 250-foot exception set forth in the above legal description.

To have and to hold the same unto the said GRANTEE and unto his heirs and assigns forever, with all appurtenances thereunto belonging.

WITNESS my hand and seal on this 15 day of July, 2002.

ARVEST TRUST COMPANY, N.A., Trustee of the Aubrey Long Revocable Trust dated May 4, 1990

By: Tommy D. Kart, Trust Officer

STA	TE	OF	ARK	ANSAS

) ss

ACKNOWLEDGMENT

COUNTY OF WASHINGTON

On this day before me, the undersigned Notary Public, duly commissioned, qualified, and acting, within and for said County and State, appeared in person the within named Tommy D. Karr, to me well known, who stated that he was a Trust Officer of Arvest Trust Company, N.A., and was duly authorized in that capacity to execute the foregoing instrument for and in the name and behalf of said trust company, and further stated and acknowledged that he had so signed, executed and delivered said foregoing instrument for the consideration, uses and purposes therein mentioned and set forth.

15+ IN TESTIMONY WE day of July, 2002	HEREOF, I have her	eunto set my ha	nd and official seal this
My Commission expires:		Carrely	n Snitt
6/14/10		Notary Public	OFFICE .
Prepared by Eirod Law Firm			MOTARY PULL SMITH
Mail Recorded Deed To:	Elrod Law Firm P. O. Drawer 460 Siloam Springs, AR	72761	WASHID ARKANSAS I COUNTY MY COMM. E. ES 6/14/2010

Mail Tax Statement To: Timothy Long

15210 Aubrey Long Road

Gentry, AR 72734

I certify under penalty of false awaaring that at least the legally correct amount of documentary stamps have been placed on this instrument.

Grantee	
Grantes_ Address_	
,,,,,,,,,,,,,,,,,,,,,,,,,,,,,,,,,,,,,,,	

ENTERED MAR 1 9 2010

TOWN OF HIGHFIL

FIDUCIARY DEED

KNOW ALL MEN BY THESE PRESENTS:

That ARVEST TRUST COMPANY, N.A., TRUSTEE FOR TIM LONG UNDER THE PROVISIONS OF THE AUBREY LONG REVOCABLE TRUST DATED MAY 4, 1990, hereinafter called GRANTOR, for valuable consideration in hand paid by TIM LONG, the receipt of which is hereby acknowledged, does hereby grant, bargain, sell, and convey unto TIM LONG, hereinafter called GRANTEE, and unto his heirs and assigns forever, all of Grantor's right, title and interest in and to the following lands lying in Beaton County, Arkaneas, to-wift and interest in and to the following lands lying in Benton County, Arkansas, to-wit:

The SW 4 of the NW 4 of Section 35, Township 19 North, Range 32 West, except five acres out of the SE Corner thereof, said five acres being 40 rods East and West by 20 rods North and South, subject to easements of record.

The South 20 acres (S½) of the NE¼ of the NE¼ of Section 34, Township 19 North, Range 32 West, Benton County, Arkansas, subject to easements of record.

To have and to hold the same unto the said GRANTEE and unto his heirs and assigns forever, with all appurtenances thereunto belonging.

WITNESS my hand and seal on	this 15th day of TANKARY , 2002.
At/73/ O'Clock	ARVEST TRUST COMPANY, N.A., Truster for Tim Long Under the Provisions of the Aubrey Long Revocable Trust dated May 4 1990
JAN 3 0 2002	
SUE HODGES Clerk and Response Benton Color (1987)	By: Tommy D. Kart, Trust Officer
STATE OF ARKANSAS	ss ACKNOWLEDGMENT
COUNTY OF WASHINGTON	
	Marana Dublic dub

On this day before me, the undersigned Notary Public, duly commissioned, qualified, and acting, within and for said County and State, appeared in person the within named Tommy D. Karr, to me well known, who stated that he was a Trust Officer of Arvest Trust Company, N.A., and was duly authorized in that capacity to execute the foregoing instrument for and in the name and behalf of said trust company, and further stated and acknowledged that he had so signed, executed trust company, and further stated and acknowledged that he had so signed, executed and delivered said foregoing instrument for the consideration, uses and purposes

therein mentioned and se			
IN TESTIMONY W 15th day of <u>Januar</u> My Commission expires:	HEREOF, I have her	Novery Publ	y hand and official seal this
Prepared by Elrod Law Firm	n		OFFICE
Mail Recorded Deed To:	Elrod Law Firm P. O. Drawer 460 Siloam Springs, AR	72761	OFFICIAL SEAL MOTARY PUBLIC ARKANSAS MY COMM. EXPINES BILLY
Mail Tay Statement To:	Tim Long		MES 6 74

15210 Aubrey Long Road Gentry, AR 72734

MAR 1 9 2010 TOWN OF HIGHFIL

NO REVENUE/DISTRIBUTION I certify under penalty of false swearing that at least the legally correct amount of documentary stamps have been placed on this instrument.

Return To FLROD LAW FIRM Box 460 - 5 MAM SPRINGE, AR 72761