



ARKANSAS SECRETARY OF STATE

MARK MARTIN

November 4, 2015

NOV 0 6 2015

The Honorable Dawn Porterfield Lonoke County Clerk PO BOX 188 Lonoke, AR 72086

RE: Annexation

Dear Mrs. Porterfield,

The following information was received and has been filed in the office of the Secretary of State. It has been filed accordingly:

County: Lonoke

City: Cabot

Annexation:

Ordinance No. 22-2015 - Dated October 29, 2015

County Court Order. C-2015-203 - Dated August 4, 2015

Plat of area to be annexed

By copy of this letter, I am sending file marked copies of all of the information to the UALR Institute for Economic Advancement, Arkansas Highway Mapping Department, TomTom, and the State Geographic Information Office. All others listed will only receive notification of the annexation by copy of this letter.

If you have any questions please do not hesitate to contact me at 1-800-482-1127 or 501-682-3476.

Sincerely,

Lacqueline Cowan

Elections Services Representative Arkansas Secretary of State

cc: UALR Institute for Economic Advancement (w/encl)

Arkansas Highway Mapping Department (w/encl)

TomTom (w/encl)

Shelby Johnson, State Geographic Information Officer GIS (w/encl)

Arkansas Municipal League (w/o encl)

Cabot City Clerk (w/o encl)

Room 256 State Capitol • Little Rock, Arkansas 72201-1094 501-682-1010 • Fax 501-682-3510 e-mail: arsos@sos.arkansas.gov • www.sos.arkansas.gov

CITY OF CABOT Tammy Yocom

City Clerk ~ Treasurer

Vicki Burt, CMC, CAMC Sr. Deputy City Clerk Accounts Receivable

LaQuita Brickell

Deputy City Clerk Payroll Administrator Janice Conway
Deputy City Clerk
Accounts Payable

Lisa Wilson Deputy City Clerk Benefits Coordinator

October 23, 2015

Ms. Dawn Porterfield Lonoke County Clerk P.O. Box 188 Lonoke, AR 72086

Ms. Porterfield,

Please record the enclosed City of Cabot annexation in the Lonoke County books and return the paperwork to my attention.

Ordinance No. 22 of 2015

Thank you.

Vicki Burt, Sr. Deputy City Clerk

City of Cabot

501-843-3566 ext. 1023

Viel Dew

2015 OCT 29 AM 8: 25

44/34

ORDINANCE NO. 25 of 2015

AN ORDINANCE ACCEPTING THE ANNEXATION OF CERTAIN TERRITORY TO THE CITY OF CABOT (TERRITORY IS COMMONLY Clube REFERRED TO AS THE TRESKELLE III, LCC ANNEX) ARKANSAS, AND MAKING SAME A PART OF THE CITY OF CABOT, ARKANSAS, ASSIGNING SAME TO WARDS, AND ZONING SAID ANNEXED TERRITORY; DECLARING AN EMERGENCY, AND FOR OTHER PURPOSES

WHEREAS, a Petition was filed on the 26th day of June 2015, with the County Clerk of Lonoke County, Arkansas, by the majority of the real estate owners of the hereinafter described territory praying that said territory be annexed to, and made a part of the City of Cabot, Arkansas; and

WHEREAS, on the 4th day of August 2015, the County Court of Lonoke County, Arkansas, found that the Petition was signed by a majority of the real estate owners in said territory; that said territory was contiguous and adjoining the present corporate limits of the City of Cabot, Arkansas; that an accurate plat or map of said territory had been filed with and made a part of said Petition; that proper notice had been given for the time and in the manner prescribed by law, and that all things pertaining thereto had been done in the manner prescribed by law, and that said lands and territory should be annexed to and made a part of the City of Cabot, Arkansas, subject to the acceptance of same by the City Council of said City at the proper time, as provided by law; and

WHEREAS, the time fixed by law for appealing from said Order of Annexation made by the County Court has expired and no appeal has been taken from said Order.

NOW, THEREFORE, BE IT ORDAINED BY THE CITY COUNCIL OF THE CITY OF CABOT, ARKANSAS:

SECTION 1: The following described lands and territories annexed to the City of Cabot, by Order of the County Court of Lonoke County, Arkansas, by its Order of August 4, 2015, be and is hereby accepted by the City of Cabot, Arkansas, said territory hereinafter described shall be hereafter deemed and taken to be a part and parcel of the limits of the City of Cabot, Arkansas, and the inhabitants residing therein shall have and enjoy all of the rights and privileges of the inhabitants within the original limits of the City of Cabot, Arkansas.

SECTION 2: The lands and territories are hereby annexed to and accepted by the City of Cabot, Arkansas, and particularly described as follows:

a) TRACT A:

A tract of land located in part of Section 26, Township 5 North, Range 10 West, Lonoke County, Arkansas, being more particularly described as follows:

Commence at the Northeast corner of the SW 1/4 NE 1/4, Section 26, T5N, R10W; thence S 89 degs. 23' W 1285.76 feet; thence S 1 deg. 31' E 658.65 feet; thence S 89 degs. 30' W 38.23 feet to the point of beginning; thence S 1 deg. 38' E 986.0 feet; thence N 89 degs. 30' E 38.23 feet; thence S 1 deg. 38' E 334.0 feet; thence S 89 degs. 30' W 1287.12 feet; thence N 1 deg. 38' W 1320.0 feet; thence N 89 degs. 30' E 1248.89 feet to the point of beginning and containing 38.138 acres, more or less.

b) TRACT B:

A tract of land located in part of the W 1/2 of Section 26, Township 5 North, Range 10 West, Lonoke County, Arkansas, being more particularly described as follows:

Commence at the Northeast Corner of the SW 1/4 NE 1/4 Section 26, Township 5 North, Range 10 West, thence South 89 degrees 23 minutes West 1285.76 feet to the point of beginning; thence South 1 degree 13 minutes East 658.65 feet; thence South 89 degrees 30 minutes West 1287.12 feet; thence South 1 degree 38 minutes East 1980.0 feet; thence South 89 degrees 30 minutes West 643.56 feet; thence North 1 degree 37 minutes 20 seconds West 2634.60 feet; thence North 89 degrees 23 minutes East 1913.44 feet to the Point of Beginning.

SECTION 3: The above described annexed lands and territories are hereby assigned and attached to Ward 2 of the City of Cabot, Arkansas, and the same shall henceforth be a part of said ward as fully as existing parts of said ward.

SECTION 4: The above described annexed lands and territories are hereby zoned R-1

RECORDED
BOOK 18 PAGE LOLD

<u>SECTION 5:</u> The followings services will be provided within a reasonable period of time upon passage of this ordinance: fire, police, trash, water and sewage and other protection and benefits.

SECTION 6: EMERGENCY. Whereas, it is found and declared by the City Council of the City of Cabot, Arkansas, that there is now an extreme urgency that the lands and territories herein be immediately annexed to and accepted by the City of Cabot, Arkansas, so that said property and the citizens and property owners of said lands and territories described herein can be entitled to fire, police, trash, water and sewage and other protection and benefit; that said benefits and protections are urgently needed now in order to allow orderly growth and development of said lands and territories. Therefore, an emergency is hereby declared to exist; this Ordinance being necessary for the preservation of public peace, health and safety shall take effect and be in full force and affect from and after its passage.

SPONSOR:

Mayor William A. "Bill" Cypert

PASSED: 8-0 DATE: 500+ 21, 2015

William A. "Bill" Cypert Mayor

APPROVED AS TO FORM:

Jim Taylor, City Attorney

ATTEST:

Tammy Yocom City Clerk~Treasurer

RECORDED Idolo

STAR-HERALD

Independent	Lonoke
☐,	

PROOF OF PUBLICATION AND INVOICE FOR LEGAL ADVERTISING

Bill To:	STUART LA	· · · · · · · · · · · · · · · · · · ·			_	MAIL P	AYMENT TO:		
	ATTN: J MICHAEL STUART			Central	Central Arkansas Newspapers				
	P O BOX 200	······································	·······	Arkansas			Box 6469		
	LONOKE, AF	R 72086		Newspapers		Pine Bluff, AR 71611			
					R	eference #	571028		
AD CO	PY:	<u>-</u>	The leg	al advertisin	g ran on the	e following d	ates:		
N THE COUN	IN THE COUNTY COURT OF COUNTY, ARKANSAS		07-08-15 07-15-22						
ON OF RE	ER OF ANNEXA AL PROPERTY SKELLE UL (1)	Notes Ass Mo	07-22-15	<u></u>		·			
ND THE CITY I ANSAS, FOR A THE CITY I TY OF CABOT, CASE NO. NOTICE OF A	OF CABOT, AR ANNEXATION IN IMITS OF THE ARKANSAS C-2015-203	t . •• ••	TOTAL (CHARGES:	\$	291.12	From 3 3 7 7 7 7 7 7 7 7 7 7 7 7 7 7 7 7 7		
askelle (II, LL juit to annex pr	.C petitions the operty to the City	· '					JUI. 2 8 25	115	
ly described as ACT A: tract of land to	as, more particu- follows: ocated in part of vinship 5 North,				STATE OF	PUBLICATION ARKANSAS DF LONOKE	LONGLE COCKLEXIC DAW, 20		
r of the SW1/4 75N, R10W; gs. 23' W 1285 deg. 31' e 658 9 degs. 30' W 3 int of beginnir g. 38' e 986.0 fe gs. 30' E 38.23 g. 38' E 334.0 fe	Northeast cor- NE1/4, Section thence S 89. 76 feet; thence 36.23 feet to the 19; thence S 1 leet; thence S 1 leet; thence S 1 leet; thence S 1	일 · 설명	Media, c County, s and durin	owner of said State of Arkans ng the publicat	weekly news sas; That I was lion of the ann	paper printed an employee	mployee of GateHo and published in of GateHouse Medi rertising in the case of LLE III, LLC	said a at	
i. 38' E 334.0 feet; thence S 89 is. 30' W 1287.12 feet; thence 1 deg. 38' w 1320.0 feet; pice N 89 degs. 30' E 1248.89 it to the point of beginning containing 38.138 acres, is or less. ACT B: act of land located in part of W1/2 of Section 26, Township orth, Range 10 West, Lonoke inty, Arkansas, being more icularly described as fol-		Pending in court, in said County and at the dates of the several publications of said advertisement stated above, and that during said periods and at said dates said newspaper was printed and has a bona fide circulation in said County, and had a bona fide circulation therein for the period of more than one month before the date of the first publication of said advertisement, and that said advertisement was published in the regular weekly issue of said newspaper as stated above.							
nmence at the of the SW1/4	Northeast Cor- NE1/4 Section orth, Hange 1(Subscribe	ed and sworn to	o before me o	n this <u>22ND</u> day	of <u>JULY</u> 2015.		
t, thence Son injuries West Froint of beg the degree 1 55 feet; thence s 30 minutes t; thence Sout Jutes East 1980	uth 89 degrees 1285.76 feet to Inning; thence 3 minutes East as South 89 degrees West 1287.12 th 1 degree 38 3.0 feet; thence as 30 minutes	scheduled jor Mügust a 10:00 aligh in the comp County funder state one Administration Building Center Street Sales and		Paula Parroll Paula Parroll Paula Parroll Paula Paula	in	Notary I Jefferso Commis	E MARTIN Public In County, Arkansas Sion #12377512 Sion Expires 07/08/2020		
\$1 643.56 feet; ree 37 minute \$1 2634.60 feet	thence North 1 es 20 seconds ; thence North minutes East	Atkansas 22086 1 a. 4 gr. fl. anyona plas phy objection in the pearance of or protection of the time of the lie anyona attack the time of the lie anyona attack the pearance of the lie anyona attack the lie and					Martin/Marc	:h 2015	

Stuart Law Firm, P.A.

Atterneys at Larv

101 East Front Street P.O. Box 206 Lonoke, AR 72086 Phone (501) 676-5500 Fax (501) 676-7547

J. Michael Stuart Ginger M. Stuart

stuartlawfirm@centurytel.net

Court Street Office Building P.O. Box 303 Carlisle, AR 72024 Phone (870) 552-7504

August 4, 2015

Jim Taylor City Attorney, City of Cabot, Arkansas P.O. Box 113 Cabot, AR 72023

RE:

Annexation of real property owned by Treskelle III, LLC and the City of Cabot

Lonoke County Circuit Court Case No. C-2015-203

Dear Jim,

Enclosed is a copy of Petition for Annexation, Proof of Publication and Order approved by the County Judge authorizing annexation for the City of Cabot.

Pursuant to Arkansas Code §40-16-45 I am enclosing a certified copy of the Order and request on behalf of my client, that if no objection to the Order is entered within 30 days, that the City Council accept the annexation by Resolution or Ordinance.

If you have any questions I would appreciate that you contact me. If its necessary to appear at the City Council meeting or before any other committee please let me know.

Sincerely,

J. Michael Stuart

JMSps

cc:

Jay O'Neal

Treskelle III, LLC

IN THE COUNTY COURT OF LONOKE COUNTY, ARKANSAS

AUG 0 4 2015

IN THE MATTER OF ANNEXATION OF REAL PROPERTY
OWNED BY TRESKELLE III, LLC AND THE CITY OF CABOT,
ARKANSAS, FOR ANNEXATION INTO THE CITY LIMITS OF
THE CITY OF CABOT, ARKANSAS
CASE NO.: C-2015-203

LONOKE CO. CLERK DAWN PORTERFIELD BY

ORDER

- 1. That this court has jurisdiction and venue is proper.
- 2. The court finds that the following described contiguous real property is hereby petitioned to be annexed into the City of Cabot, Arkansas:

TRACT A:

A tract of land located in part of Section 26, Township 5 North, Range 10 West, Lonoke County, Arkansas, being more particularly described as follows:

Commence at the Northeast corner of the SW1/4 NE1/4, Section 26, T5N, R10W; thence S 89 degs. 23' W 1285.76 feet; thence S 1 deg. 31' e 658.65 feet; thence S 89 degs. 30' W 38.23 feet to the point of beginning; thence S 1 deg. 38' e 986.0 feet; thence N 89 degs. 30' E 38.23 feet; thence S 1 deg. 38' E 334.0 feet; thence S 89 degs. 30' W 1287.12 feet; thence N 1 deg. 38' w 1320.0 feet; thence N 89 degs. 30' E 1248.89 feet to the point of beginning and containing 38.138 acres, more or less.

TRACT B:

A tract of land located in part of the W1/2 of Section 26, Township 5 North, Range 10 West, Lonoke County, Arkansas, being more particularly described as follows:

Commence at the Northeast Corner of the SW1/4 NE1/4 Section 26, Township 5 North, Range 10 West, thence South 89 degrees 23 minutes West 1285.76 feet to the point of beginning; thence South 1 degree 13 minutes East

658.65 feet; thence South 89 degrees 30 minutes West 1287.12 feet; thence South 1 degree 38 minutes East 1980.0 feet; thence South 89 degrees 30 minutes West 643.56 feet; thence North 1 degree 37 minutes 20 seconds West 2634.60 feet; thence North 89 degrees 23 minutes East 1913.44 feet to the Point of Beginning.

- 3. The property described above is contiguous to and adjoins to the City of Cabot, Lonoke County, Arkansas.
 - 4. That Notice of Annexation was duly published as required by law.
 - 5. That no objections to the annexation petition has been filed with this Court.
- 6. The Petition is granted. The property described herein shall be annexed and shall be part of the City of Cabot, Lonoke County, Arkansas.

IT IS THEREFORE ORDERED AND ADJUDGED that the property described herein shall be annexed and shall be part of the City of Cabot, Lonoke County, Arkansas, and the Petition is hereby granted.

IT IS SO ORDERED.

Michael Stuart

/8TUART LAW FIRM, P.A.


P.O. Box 206

Lonoke, AR 72086

(501) 676-5500

AR Bar No. 74143

CERTIFIED COPY
STATE OF ARKANSUS, COUNTY OF LONDING



IN THE COUNTY COURT OF LONOKE COUNTY, ARKANSAS

IN THE MATTER OF ANNEXATION OF REAL PROPERTY OWNED BY TRESKELLE III, LLC AND THE CITY OF CABOT, ARKANSAS, FOR ANNEXATION INTO THE CITY LIMITS OF THE CITY OF CABOT, ARKANSAS

CASE NO. <u>C-2015-</u>203

PETITION FOR ANNEXATION

Come now Petitioner, Treskelle III, LLC, Arkansas and for its Petition for Annexation of the following described real property, as more particularly described in Paragraph Four (4) below, Petitioner state and affirm the following:

- 1. Petitioner Treskelle III, LLC is the true and correct title owner of the real property identified as more particularly described in Paragraph Four (4) below, and Petitioner Treskelle III, LLC represents and constitutes One Hundred Percent (100%) ownership of said lands.
- 2. Because portions of real estate adjacent to the adjoining the real property in question have previously been annexed into the City of Cabot, Arkansas, it is logical and proper that the real property identified and described below be annexed into the City of Cabot, Arkansas. Though said contiguous real property shall become part and parcel of the City of Cabot, Arkansas, any such facilities and real property shall remain and be operated as privately owned real property.
- 3. The following described contiguous real property is hereby petitioned to be annexed into the City of Cabot, Arkansas:
 - (a) TRACT A:

A tract of land located in part of Section 26, Township 5 North, Range 10 West, Lonoke County, Arkansas, being more particularly described as follows:

Commence at the Northeast corner of the SW1/4 NE1/4, Section 26, T5N, R10W; thence S 89 degs. 23' W 1285.76 feet; thence S 1 deg. 31' e 658.65 feet; thence S 89 degs. 30' W 38.23 feet to the point of beginning; thence S 1 deg. 38' e 986.0 feet; thence N 89 degs. 30' E 38.23 feet; thence S 1 deg. 38' E 334.0 feet; thence S 89 degs. 30' W 1287.12 feet; thence N 1 deg. 38' w 1320.0 feet; thence N 89 degs. 30' E 1248.89 feet to the point of beginning and containing 38.138 acres, more or less.

(b) TRACT B:

A tract of land located in part of the W1/2 of Section 26, Township 5 North, Range 10 West, Lonoke County, Arkansas, being more particularly described as follows:

Commence at the Northeast Corner of the SW1/4 NE1/4 Section 26, Township 5 North, Range 10 West, thence South 89 degrees 23 minutes West 1285.76 feet to the point of beginning; thence South 1 degree 13 minutes East 658.65 feet; thence South 89 degrees 30 minutes West 1287.12 feet; thence South 1 degree 38 minutes East 1980.0 feet; thence South 89 degrees 30 minutes West 643.56 feet; thence North 1 degree 37 minutes 20 seconds West 2634.60 feet; thence North 89 degrees 23 minutes East 1913.44 feet to the Point of Beginning.

4. A true and correct map of said contiguous real property reflecting in all areas affected by said annexation is attached hereto, identified as Exhibit A, and made a part hereof.

5. Petitioners hereby request that this Court hold a public hearing on this matter on the day of Lonoke County, Administration

Building, 301 North Center Street, Suite 201, Lonoke, Arkansas 72086, to address Petitioners' request for annexation of real property described herein above.

WHEREFORE, Petitioners Treskelle III, LLC and the City of Cabot, Arkansas, having fully petitioned, hereby request that this court grant their Petition for Annexation of the above described real property; for a public hearing to address said petition; and, for any and all other relief to which may be entitled.

Respectfully Submitted,

For Petitioner Traskelle III, LLC:

Zachary Taylor,

as Member of Treskelle III, LLC

Healea Taylor,

As Member of Treskelle III, LLC

RECORDED LOTS

ACKNOWLEDGMENT

STATE OF Idaho)
COUNTY OF (atah)

Before me, a Notary Public in and for said State and County, personally came **ZACHARY TAYLOR**, to me personally well known to be the individual, who stated that they are a member of Treskelle III, LLC, and were duly authorized in their capacities to execute the foregoing Instrument for and in the name and behalf of said limited liability company, and further stated and acknowledged that they had so signed, executed and delivered said foregoing instruments for the consideration, uses and purposes therein mentioned and set forth.

IN WITNESS WHEREOF, I here unto set my hand and affix my official seal this 27 day of February, 2015.

My Commission Expires:

06/02/2020

AUBLIC OF IDAKINI

Building, 301 North Center Street, Suite 201, Lonoke, Arkansas 72086, to address Petitioners' request for annexation of real property described herein above.

WHEREFORE, Petitioners Treskelle III, LLC and the City of Cabot, Arkansas, having fully petitioned, hereby request that this court grant their Petition for Annexation of the above described real property; for a public hearing to address said petition; and, for any and all other relief to which may be entitled.

Respectfully Submitted,

For Petitioner Traskelle III, LLC:

Zachary Taylor,

as Member of Treskelle III, LLC

Hedra E

Healea Taylor,

As Member of Treskelle III, LLC

ACKNOWLEDGMENT

STATE OF North Carolina)			
	,			
COUNTY OF)			
Olange .				
Before me a N	otary Public	in and for said	State and Co	unt

Before me, a Notary Public in and for said State and County, personally came **HEALEA TAYLOR**, to me personally well known to be the individual, who stated that they are a member of Treskelle III, LLC, and were duly authorized in their capacities to execute the foregoing Instrument for and in the name and behalf of said limited liability company, and further stated and acknowledged that they had so signed, executed and delivered said foregoing instruments for the consideration, uses and purposes therein mentioned and set forth.

IN WITNESS WHEREOF, I here unto set my hand and affix my official seal this <u>Joth</u>
day of <u>February</u>, <u>2015</u>.


Aultte Mallee

NOTARY PUBLIC

My Commission Expires:

October 15, 2015

RECORDED BOOK 18 PAGE LATE



RECORDED 677


(STAR-HERALD
	$\overline{\mathcal{S}}$

Independent	Lonoke
1 1	

PROOF OF PUBLICATION AND INVOICE FOR LEGAL ADVERTISING

Bill To:	STUART LAV	V FIRM				MAIL P	AYMENT TO:	
	D O DOV 200			Central	Central Arkansas Nowananors			
				4rkansas		PO Box 6469		
	LONOKE, AR	72086		Newspaper	: /		Jff, AR 71611	
				4			,	
					Re	eference #	571028	
		·						
AD CO	PY:		The leg	al advertisir	ng ran on the	e following d	lates:	
N THE COUN	N THE COUNTY COURT OF		07-08-15 07-15-22					
THE HATTI	NTY, ARKANSAS ER OF ANNEXA FAL PROPERTY		07-22-15				1	
ND THE CITY	RSKELLE III, LLC OF CABOT, AR ANNEXATION IN-	:	· · · · · · · · · · · · · · · · · · ·	<u>,</u>			· · · · · · · · · · · · · · · · · · ·	
THE CITY I TY OF CABOT CASE NO. NOTICE OF	LIMITS OF THE , ARKANSAS C-2015-203 ANNEXATION	in the second se	TOTAL C	HARGES:	\$	291.12	Table 1 Carlot 1 Carlot 1	
pekelle III, Li Durt to annex pr	LC petitions the roperty to the City sas, more particu-				5555555		JUL 2 8 2015	
Act of land to	follows:	<i>ī</i>			STATE OF	PUBLICATION ARKANSAS OF LONOKE	£0430,205 6 ,200	
inge 10 West,	vnship 5 North, Lonoke County,	ξ ₀			0001111	OI COITORE	·	
gan≄as, being gescribed as fi	more particulary						mployee of GateHouse	
immence at the	e Northeast cor-						and published in said	
TEN, RIOW	; thence S 89.⊈		and during	a the publica	sas; inat i was tion of the anni	an employee (exed legal adv	of GateHouse Media at rertising in the case of:	
deg. 31' e 658	3.76 feet; thence 3.65 feet; thence		and donn	g me poblica	morror me anni	caca iogai auv	chising in the case of.	
😭 degs. 30' W :	38.23 feet to the ng; thence S 1	.; :	ANNEXATIO	ON OF REAL P	ROPERTY OWN	ED BY TRESKE	LLE III. LLC	
38' e 986.0 te	eet; thence N 89							
38 E 334.0 fe	feet; thence S 1 eet; thence S 89							
9. 30' W 1287.	.12 feet; thence w 1320.0 feet;					——————————————————————————————————————		
্লুনে#y. ১৪ ১ Bice N 89 degs	w 1320.0 teet; s. 30' E 1248.89	14	Pendina ir	n court, in said	d County and a	at the dates of	the several publications	
	t of beginning : 38.138 acres.						ng said periods and at	
or less.	401100,						bona fide circulation in	
et of land lo	cated in part of						for the period of more	
77/2 of Section	on 26, Township						t publication of said	
inty, Arkansa:	s, being more :	1			ur sala aaveni vspaper as stat		published in the regular	
ìs:	orlbed as fol-	:	11 Octor 1201	30 0, 30,0 1,01	rspaper as star	od dboro.		
101 the SW1/4	Northeast Cor- NET/4 Section lorth, Range 1(Subscribed	d and sworn to	o before me or	n this <u>22ND</u> day	of JULY 2015.	
thence So	uth 69 degrees			1-0(2)	0.	LEGI	E MARTIN	
THOUGH West	1285.76 feet to			Paula Pamal	<u></u>	- Notary		
da di decree 1	3 minutes East		CONTRACTOR OF THE STATE OF THE	r actor i dirigi	·	I	n County, Arkansas	
per ou minutes	s West 1287.12		D.	A Mai	Le .	1	ssion #12377512	
thence Soul	th 1 dearce 3A 🗓	TOTAL STREET,	3	TALE IN OUT	ın	_ Commis	sion Expires 07/08/2020	
#th 89 degree	0.0 feet; thence	The state of the s	1 T T T T T T T T T T T T T T T T T T T	Notary Públi	C	<u> </u>	·	
\$1 643.56 feet ;	thence North 1	and Adjust the sale					Martin/March 201	
#1 2634.60 feet	t: thence North							
suppress 23 3.44 feet to th	minutes East re Point of Be-					RE	CORDED	
ning.	o, De- 3	I WE DAY EDITOR				18	CORDED PAGE 678	
	•	2004 A 2006	A THE STATE OF			BOOK 10	PAGE	

GOUNT DO THE STATE OF



f, Dawn Porterfield, County Clerk within and to the County and State aforesaid, do hereby certify that the greesed and toregoing instrument of writing a true and correct copy of District Try Otto No. 22 of 7015 Recorded this 1 day of 0.10 Day 2015 Recorded Book Vol. 19 Page 187 INTESTIMONY WHEREOF I have been a said Court on the 251 day of 0.10 Day 2015 Recorded Book Vol. 19 Page 187 INTESTIMONY WHEREOF I have been a said Court on the 251 day of 0.10 Day 2015 Recorded Book Vol. 19 Page 187 INTESTIMONY WHEREOF I have been a said Court on the 251 day of 0.10 Day 2015 Recorded Book Vol. 19 Page 187 INTESTIMONY WHEREOF I have been a said Court on the 251 day of 0.10 Day 2015 Recorded Book Vol. 19 Page 187 INTESTIMONY WHEREOF I have been a said Court on the 251 day of 0.10 Day 2015 Recorded Book Vol. 19 Page 187 INTESTIMONY WHEREOF I have been a said Court on the 251 day of 0.10 Day 2015 Recorded Book Vol. 19 Page 187 INTESTIMONY WHEREOF I have been a said Court on the 251 day of 0.10 Day 2015 Recorded Book Vol. 19 Page 187 INTESTIMONY WHEREOF I have been a said Court on the 251 day of 0.10 Day 2015 Recorded Book Vol. 19 Page 187 INTESTIMONY WHEREOF I have been a said Court on the 251 day of 0.10 Day 2015 Recorded Book Vol. 19 Page 187 INTESTIMONY WHEREOF I have been a said Court on the 251 day of 0.10 Day 2015 Recorded Book Vol. 19 Page 187 INTESTIMONY WHEREOF I have been a said Court on the 251 day of 0.10 Day 2015 Recorded Book Vol. 19 Page 187 INTESTIMONY WHEREOF I have been a said Court on the 251 day of 0.10 Day 2015 Recorded Book Vol. 19 Page 187 INTESTIMONY WHEREOF I have been a said Court on the 251 day of 0.10 Day 2015 Recorded Book Vol. 2015 Recorded Book Vol. 19 Page 187 INTESTIMONY WHEREOF I have been a said Court on the 251 day of 0.10 Day 2015 Recorded Book Vol. 201

By Courtry Charles Deputy Cle

IN THE COUNTY COURT OF LONOKE COUNTY, ARKANSAS

AUG 0 4 2015

IN THE MATTER OF ANNEXATION OF REAL PROPERTY OWNED BY TRESKELLE III, LLC AND THE CITY OF CABOT, ARKANSAS, FOR ANNEXATION INTO THE CITY LIMITS OF THE CITY OF CABOT, ARKANSAS

LONOKE CO. CLERK DAWN PORTERFIELD BY

CASE NO.: C-2015-203

ORDER

- 1. That this court has jurisdiction and venue is proper.
- 2. The court finds that the following described contiguous real property is hereby petitioned to be annexed into the City of Cabot, Arkansas:

TRACT A:

A tract of land located in part of Section 26, Township 5 North, Range 10 West, Lonoke County, Arkansas, being more particularly described as follows:

Commence at the Northeast corner of the SW1/4 NE1/4, Section 26, T5N, R10W; thence S 89 degs. 23' W 1285.76 feet; thence S 1 deg. 31' e 658.65 feet; thence S 89 degs. 30' W 38.23 feet to the point of beginning; thence S 1 deg. 38' e 986.0 feet; thence N 89 degs. 30' E 38.23 feet; thence S 1 deg. 38' E 334.0 feet; thence S 89 degs. 30' W 1287.12 feet; thence N 1 deg. 38' w 1320.0 feet; thence N 89 degs. 30' E 1248.89 feet to the point of beginning and containing 38.138 acres, more or less.

TRACT B:

A tract of land located in part of the W1/2 of Section 26, Township 5 North, Range 10 West, Lonoke County, Arkansas, being more particularly described as follows:

Commence at the Northeast Corner of the SW1/4 NE1/4 Section 26, Township 5 North, Range 10 West, thence South 89 degrees 23 minutes West 1285.76 feet to the point of beginning; thence South 1 degree 13 minutes East 658.65 feet; thence South 89 degrees 30 minutes West 1287.12 feet; thence South 1 degree 38 minutes East 1980.0 feet; thence South 89 degrees 30 minutes West 643.56 feet; thence North 1 degree 37 minutes 20 seconds West 2634.60 feet; thence North 89 degrees 23 minutes East 1913.44 feet to the Point of Beginning.

- The property described above is contiguous to and adjoins to the City of Cabot,
 Lonoke County, Arkansas.
 - 4. That Notice of Annexation was duly published as required by law.
 - 5. That no objections to the annexation petition has been filed with this Court.
- 6. The Petition is granted. The property described herein shall be annexed and shall be part of the City of Cabot, Lonoke County, Arkansas.

IT IS THEREFORE ORDERED AND ADJUDGED that the property described herein shall be annexed and shall be part of the City of Cabot, Lonoke County, Arkansas, and the Petition is hereby granted.

IT IS SO ORDERED.

Michael Stuart

STUART LAW FIRM, P.A.

P.O. Box 206

Lonoke, AR 72086

(501) 676-5500

AR Bar No. 74143

august 4

CERTIFIED CO

STATE OF ARKANSAS, COUNTY OF LONCKE

I, Down Porterfield, County Clark within and to the County and Stat
afterestid, do hereby carify that the americal and foregoing instrument of writing
a true and corred copy of Cratta Anne vi ha to be to be to be corred to

IN TESTIMONY WHEREOF I have hereunto set my hand and officed the science of COCTANA.

Down principle 20

ORDINANCE NO. 25 of 2015

AN ORDINANCE ACCEPTING THE ANNEXATION OF

CERTAIN TERRITORY TO THE CITY OF CABOT (TERRITORY IS COMMONLY CLUBER COMMONLY COMMON COMMONLY CO

WHEREAS, a Petition was filed on the 26th day of June 2015, with the County Clerk of Lonoke County, Arkansas, by the majority of the real estate owners of the hereinafter described territory praying that said territory be annexed to, and made a part of the City of Cabot, Arkansas; and

WHEREAS, on the 4th day of August 2015, the County Court of Lonoke County, Arkansas, found that the Petition was signed by a majority of the real estate owners in said territory; that said territory was contiguous and adjoining the present corporate limits of the City of Cabot, Arkansas; that an accurate plat or map of said territory had been filed with and made a part of said Petition; that proper notice had been given for the time and in the manner prescribed by law, and that all things pertaining thereto had been done in the manner prescribed by law, and that said lands and territory should be annexed to and made a part of the City of Cabot, Arkansas, subject to the acceptance of same by the City Council of said City at the proper time, as provided by law; and

WHEREAS, the time fixed by law for appealing from said Order of Annexation made by the County Court has expired and no appeal has been taken from said Order.

NOW, THEREFORE, BE IT ORDAINED BY THE CITY COUNCIL OF THE CITY OF CABOT, ARKANSAS:

SECTION 1: The following described lands and territories annexed to the City of Cabot, by Order of the County Court of Lonoke County, Arkansas, by its Order of August 4, 2015, be and is hereby accepted by the City of Cabot, Arkansas, said territory hereinafter described shall be hereafter deemed and taken to be a part and parcel of the limits of the City of Cabot, Arkansas, and the inhabitants residing therein shall have and enjoy all of the rights and privileges of the inhabitants within the original limits of the City of Cabot, Arkansas.

SECTION 2: The lands and territories are hereby annexed to and accepted by the City of Cabot, Arkansas, and particularly described as follows:

a) TRACT A:

A tract of land located in part of Section 26, Township 5 North, Range 10 West, Lonoke County, Arkansas, being more particularly described as follows:

Commence at the Northeast corner of the SW 1/4 NE 1/4, Section 26, T5N, R10W; thence S 89 degs. 23' W 1285.76 feet; thence S 1 deg. 31' E 658.65 feet; thence S 89 degs. 30' W 38.23 feet to the point of beginning; thence S 1 deg. 38' E 986.0 feet; thence N 89 degs. 30' E 38.23 feet; thence S 1 deg. 38' E 334.0 feet; thence S 89 degs. 30' W 1287.12 feet; thence N 1 deg. 38' W 1320.0 feet; thence N 89 degs. 30' E 1248.89 feet to the point of beginning and containing 38.138 acres, more or less.

b) TRACT B:

A tract of land located in part of the W 1/2 of Section 26, Township 5 North, Range 10 West, Lonoke County, Arkansas, being more particularly described as follows:

Commence at the Northeast Corner of the SW 1/4 NE 1/4 Section 26, Township 5 North, Range 10 West, thence South 89 degrees 23 minutes West 1285.76 feet to the point of beginning; thence South 1 degree 13 minutes East 658.65 feet; thence South 89 degrees 30 minutes West 1287.12 feet; thence South 1 degree 38 minutes East 1980.0 feet; thence South 89 degrees 30 minutes West 643.56 feet; thence North 1 degree 37 minutes 20 seconds West 2634.60 feet; thence North 89 degrees 23 minutes East 1913.44 feet to the Point of Beginning.

SECTION 3: The above described annexed lands and territories are hereby assigned and attached to Ward 2 of the City of Cabot, Arkansas, and the same shall henceforth be a part of said ward as fully as existing parts of said ward.

SECTION 4: The above described annexed lands and territories are hereby zoned R-1

SECTION 5: The followings services will be provided within a reasonable period of time upon passage of this ordinance: fire, police, trash, water and sewage and other protection and benefits.

SECTION 6: EMERGENCY. Whereas, it is found and declared by the City Council of the City of Cabot, Arkansas, that there is now an extreme urgency that the lands and territories herein be immediately annexed to and accepted by the City of Cabot, Arkansas, so that said property and the citizens and property owners of said lands and territories described herein can be entitled to fire, police, trash, water and sewage and other protection and benefit; that said benefits and protections are urgently needed now in order to allow orderly growth and development of said lands and territories. Therefore, an emergency is hereby declared to exist; this Ordinance being necessary for the preservation of public peace, health and safety shall take effect and be in full force and affect from and after its passage.

SPONSOR:

Mayor William A. "Bill" Cypert

PASSED: 8-0 DATE: Supt. 21, 2015

William A. "Bill" Cypert Mayor

APPROVED AS TO FORM:

Jim Taylor, City Attorney

ATTEST:

Tammy Yocom City Clerk~Treasurer

STATE OF ARKANSAS, COUNTY OF LONGXE

I, Down Porterfield, County Clark within and to the County or inforesoid, do hereby certify that the arrayed and foregoing instrument of the county of the county

his 29 day of 10 km 20 15 Recorded Book Vol. 10 Page Letter IN TESTIMONY WHEREOF I have breven to set my hand and affixed the seal of

By Court while Deputy Clea

RECORDED

OOK_18__PAGE_