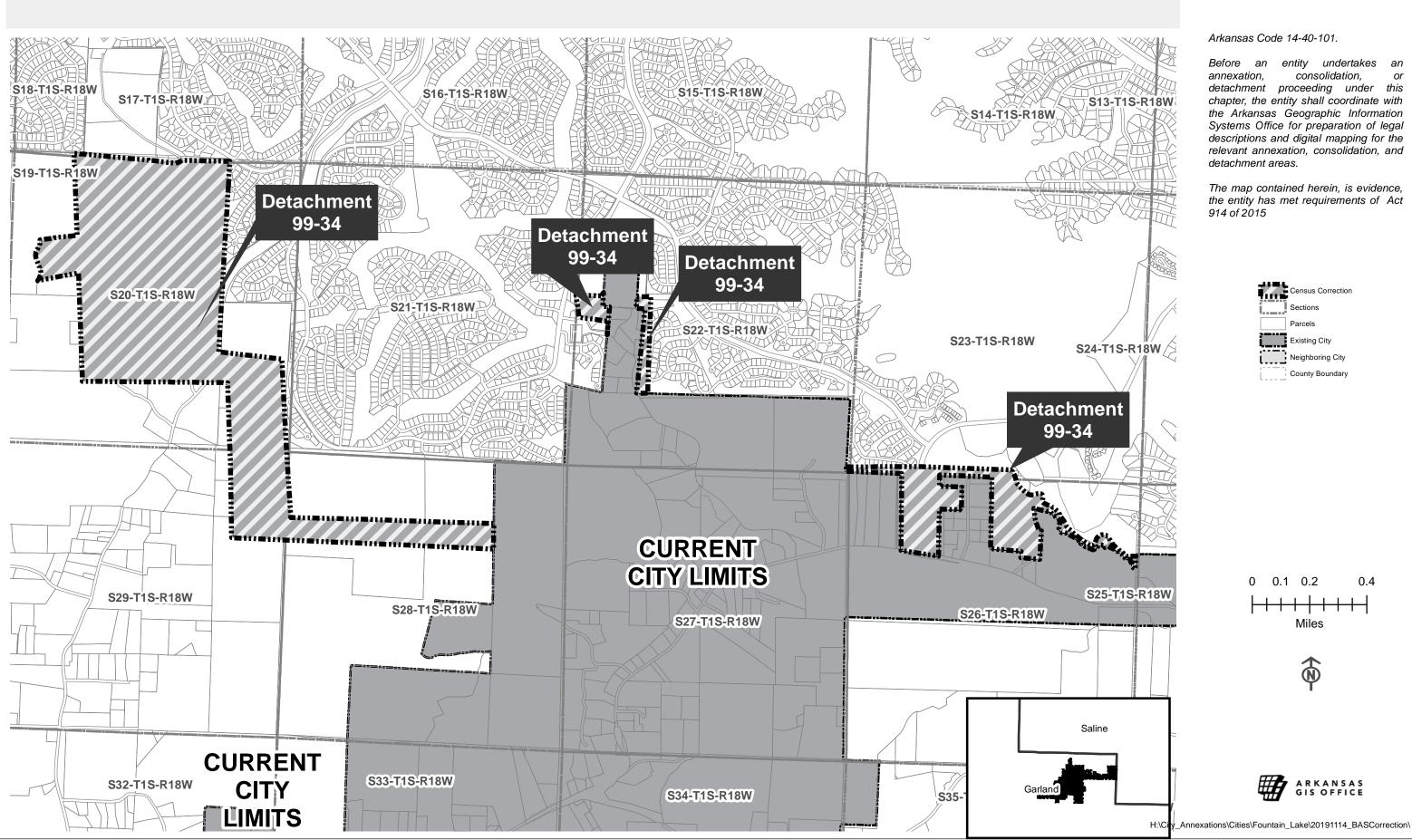
### BAS Correction Detachment 99-34: City of Fountain Lake \*for Census only - was already shown detached in state map



City: Fountain Lake

Mayor: Jack Fields



### State of Arkansas SECRETARY OF STATE



December 20, 1999

The Honorable Nancy Johnson Garland County Clerk 501 Ouachita—Room 103 Hot Springs, AR 71901

Dear Ms. Johnson:

The Following Information has been recorded and filed in the Office of the Secretary of State:

Date: 12/20/1999

County: Garland

City: Fountain Lake

Annexation:

Ordinance No. -

Co. Order No.

-99-34-Detachment of Land

Plat

...

Election Island

1

Incorporation:

Ordinance No.

Co. Order No.

Plat

Election

Census Information

1st Class City 2nd Class City

**Incorporated Town** 

I have forwarded this information to the Arkansas Municipal League. If you have any further questions please do not hesitate to contact me at 1-800-482-1127 or 682-3451.

Sincerely,

Tena Arnold

Election Services Representative

RECEIVED

APR 2 7 2005

PLANNING AND RESEARCH



IN THE COUNTY COURT OF GARLAND COUNTY, ARKANSAS DEC 20 1999

SHARON PRIEST SECRETARY OF STATE

IN THE MATTER OF THE DETACHMENT OF CERTAIN LANDS FROM THE BOUNDARIES OF THE TOWN OF FOUNTAIN LAKE, ARKANSAS

NO. CC-99-34

#### **ORDER**

On the date noted hereinbelow came on the Petition of Hot Springs Village Property Owners' Association to the Town of Fountain Lake, Arkansas requesting the detachment of certain lands located in Hot Springs Village, a private community, which were mistakenly and inadvertently included in the municipal boundaries of the Town of Fountain Lake, Arkansas, together with a certain Resolution adopted by the Town Council of the Town of Fountain Lake, Arkansas at its meeting on December 6, 1999, granting such detachment, and having reviewed said documents, this Court hereby enters the following Order:

- 1. This Court acknowledges the detachment from the boundaries of the Town of Fountain Lake, Arkansas as described and set out in the legal descriptions attached to the Petition and Resolution and hereby approves same.
- 2. That the Petition and Resolution, together with this Order, shall be spread upon the records of Garland County, Arkansas by the Garland County Clerk, and shall



1-1119

be submitted to the Arkansas Secretary of State for spread upon the records of the State of Arkansas.

DATED this 10<sup>th</sup> day of December, 1999.

LARRY WILLIAMS

Garland County Judge



DEC 20 1999

### THE TOWN OF FOUNTAIN LAKE, ARKANSAS

SHARON PRIEST SECRETARY OF STATE

IN THE MATTER OF THE DETACHMENT OF CERTAIN LANDS FROM THE BOUNDARIES OF THE TOWN OF FOUNTAIN LAKE, ARKANSAS

0001

### RESOLUTION

WHEREAS, HOT SPRINGS VILLAGE PROPERTY OWNERS' ASSOCIATION (HSVPOA), a private community located on a portion of the boundary of the now incorporated Town of Fountain Lake, Arkansas, said private community having its own Public Works Department, utility systems, security and fire services, etc., and not being in need of any services or facilities of the town; and

WHEREAS, the incorporators of the Town of Fountain Lake, Arkansas never intended to include any of the lands within the boundaries of Hot Springs Village as a part of their municipality and such inclusion was inadvertent and mistaken; and

WHEREAS, Hot Springs Village Property Owners' Association has filed with this governing body a Petition requesting a Resolution from the Town Council abandoning and detaching certain described lands as set out in the legal descriptions submitted herein on Exhibit "A", together with plats of the location of said properties; and

WHEREAS, representatives of this council have verified that the lands requested to be detached are the property of Hot Springs Village Property Owners' Association or are lands located within the said private development; and

WHEREAS, there are no residents in the lands to be detached and abandoned and the lands are all on the boundary of the municipality;

NOW, THEREFORE, BE IT RESOLVED, BY THE TOWN COUNCIL OF THE TOWN OF FOUNTAIN LAKE, ARKANSAS:

That the boundary of the Town of Fountain Lake, Arkansas should be, and is hereby, modified to abandon and detach all lands reflected in the legal descriptions attached hereto and made a part hereof and noted as the "LESS AND EXCEPT" properties, said lands being lands owned by Hot Springs Village Property Owners' Association and/or located within said private community and which should not be within the boundaries of the Town of Fountain Lake, Arkansas;

Furthermore, that the newly described legal boundaries of the Town of Fountain Lake, Arkansas should be delivered to the Garland County Judge and said detachment and abandonment spread upon the records of said Garland County, Arkansas;

Furthermore, that the new legal boundaries of the Town of Fountain Lake, Arkansas should be delivered to the Arkansas Secretary of State and spread upon the records of the State of Arkansas:

Furthermore, that the newly elected and acting officials of the Town of Fountain Lake, Arkansas are hereby authorized and directed to take any and all other necessary and legal steps to carry out this detachment of lands.

THIS RESOLUTION adopted by the Town Council of the Town of Fountain Lake, Arkansas on this \_\_\_ day of December, 1999.

12-7-99
ATTEST:
Betty Jaylon
5-1-2003



### **EXHIBIT "A"**

DEC 20 1999

SHARON PRIEST SECRETARY OF STATE

Township 1 South, Range 18 West, Section 20: E½ SE¼; NW SE, NE SW; E½ NW¼; W½ NE¼; Section 22: S½ S½; E½ NW SW; S½ SW NW; Section 24: S½ SE¼; Section 25: NE¼; S½ NW¼; Section 26: NW¼; S½ NE¼; pt. N½ NE¼ "south of river" Section 27: (all) Section 28: E½ E½; North ½ NW¼; NW NE; Section 29: NE NE; Section 33: NE¼ NE¼ NE¼; Section 34: N½ N½; SE¼;S½ NE¼; SE NW; Section 35: W½ NW NW in Garland County, Arkansas.

### LESS AND EXCEPT:

TRACT A: A part of the North Half of the Northwest Quarter of Section 26, Township 1 South, Range 18 West, Garland County, Arkansas, described as follows: Beginning at the Northeast corner of the NW1/4 NW1/4 of said Section 26, and run thence North 87 degrees 50 minutes 36 seconds West along the North line of said NW1/4 NW1/4, 317.00 feet; thence South 01 degree 29 minutes 49 seconds West 1397.09 feet to the North Right-of-Way of Arkansas State Highway No. 5; thence South 80 degrees 38 minutes 42 seconds East along the said North Right-of-Way 702.00 feet; thence North 01 degree 44 minutes 58 seconds East 855.01 feet; thence South 87 degrees 50 minutes 36 seconds East 410.00 feet to the West line of a road; thence North 01 degree 44 minutes 58 seconds East along the said West line of road, 419.99 feet; thence North 87 degrees 50 minutes 36 seconds West, 410.00 feet; thence North 01 degree 44 minutes 58 seconds East, 210.00 feet to the North line of said N½ NW1/4; thence North 87 degrees 50 minutes 36 seconds West along the said North line, 385.00 feet to the Point of Beginning.

TRACT B: A part of the Northeast Quarter of Section 26, Township 1 south, Range 18 West, Garland County, Arkansas, being located on the North side of Arkansas State Highway No. 5, described as follows: Beginning at the Northwest corner of the said NE½ of Section 26, and run thence South 02 degrees 09 minutes 13 seconds West along the West line of said NE½, 1321.27 feet; thence South 87 degrees 46 minutes 54

seconds East, 561.64 feet; thence South 02 degrees 28 minutes 29 seconds West, 123.59 feet; thence South 87 degrees 49 minutes 19 seconds East, 344.94 feet; thence North 02 degrees 29 minutes 49 seconds East, 525.00 feet; thence North 87 degrees 49 minutes 19 seconds West, 42.99 feet; thence North 20 degrees West, 219.00 feet; thence North 10 degrees 20 minutes West, 210.00 feet; thence South 78 degrees East, 200.00 feet to a creek; thence along said creek to a point located 1600.00 feet South of the Northeast corner of said Section 26; thence North 02 degrees 09 minutes 24 seconds East along the East line of said Section 26, 1600.00 feet to the Northeast corner of said Section 26; thence North 87 degrees 50 minutes 36 seconds West along the North line of said Section 26, 1816.72 feet; thence South 10 degrees 47 minutes 23 seconds East, 112.06 feet; thence South 65 degrees 02 minutes 38 seconds West, 181.16 feet; thence North 53 degrees 08 minutes 14 seconds West, 257.42 feet; thence North 40 degrees 41 minutes 01 seconds West, 62.06 feet to the North line of said Section 26; thence North 87 degrees 49 minutes 03 seconds West, 470.57 feet to the Point of Beginning.

TRACT C: All of the Northeast Quarter, also the North Half of the Southeast Quarter, also the North Half of the Northwest Quarter, also the Southeast Quarter of the Northwest Quarter, also the Northeast Quarter of the Southwest Quarter and part of the Southwest Quarter of the Northwest Quarter and part of the Northwest Quarter of the Southwest Quarter all in Section 22, Township 1 South, Range 18 West, Garland County, Arkansas, described as follows: Beginning at the Northwest corner of said Section 22 and run thence South 05 degrees 03 minutes 20 seconds West along the West line of said Section 22, 3900.79 feet; thence South 76 degrees 04 minutes 29 seconds East along the South line of Rincon Subdivision, 659.16 feet; North 05 degrees 24 minutes 42 seconds East along the East line of said Rincon Subdivision, 1597.33 feet; thence North 84 degrees 27 minutes 24 seconds West, 88.20 feet; thence North 02 degrees 10 minutes 04 seconds East, 670.68 feet to the South line of Casino Subdivision; thence South 85 degrees 26 minutes 24 seconds East along the South line of said Casino Subdivision, 594.01 feet; thence South 02 degrees 16 minutes 06 Seconds West, 680.80 feet; thence South 84

degrees 27 minutes 24 seconds East, 150.00 feet to the West line of Remolino Subdivision; thence South 05 degrees 33 minutes 13 seconds West along the West line of Remolino Subdivision, 1627.10 feet; thence South 89 degrees 38 minutes 01 seconds East along the South line of said Remolino Subdivision and Cardenal Subdivision, 4060.03 feet to the East line of said Section 22; thence North 03 degrees 58 minutes 08 seconds-East along the East line of said Section 22, 3973.10 feet to the Northeast corner of said Section 22; thence North 87 degrees 50 minutes 17 seconds West along the North line of said Section 22, 5280.00 feet, more or less, to the Point of Beginning.

FILED

# IN THE TOWN COUNCIL OF THE TOWN OF FOUNTAIN LAKE, ARKANSAS

DEC 20 1999

SHARON PRIEST SECRETARY OF STATE

CC-99-34

## PETITION FOR ABANDONMENT AND DETACHMENT OF CORPORATE LANDS

Come HOT SPRINGS VILLAGE PROPERTY OWNERS' ASSOCIATION, an Arkansas Non-Profit Corporation, by and through its General Manager, Dave Johnston, together with the attorney for said association, Don M. Schnipper, and hereby file this Petition with the TOWN OF FOUNTAIN LAKE, ARKANSAS.

### WITNESSETH:

WHEREAS, Petitioner is a private community located on a portion of the boundary of the now incorporated Town of Fountain Lake, Arkansas, said private community having its own Public Works Department, utility systems, security and fire services, etc. and is not in need of any services or facilities of the town; and

WHEREAS, the incorporators of the Town of Fountain Lake have been unanimous in stating they did not intend to include any of the lands within the boundaries of Hot Springs Village as a part of their municipality, and that the inclusion of any sections was inadvertent and mistaken; and

OOD, SMITH, SCHNIPPER & CLAY
ATTORNEYS AT LAW
SMITH BUILDING
123 MARKET STREET
HOT SPRINGS, ARKANSAS
71901
501/674-1252

FAX 501/624-6553

DEC 9 1999

WHEREAS, there are no residents in the lands to be detached and abandoned by the town and the said lands are all on the boundary of the municipality; and

WHEREAS, the private community, operating through its governing body, HOT SPRINGS VILLAGE PROPERTY OWNERS' ASSOCIATION, has provided the Town Council of the Town of Fountain Lake, Arkansas with legal descriptions and plats of the land to be detached and the council has verified that said lands are within the boundaries of Hot Springs Village;

NOW, THEREFORE, Petitioner request the adoption of a Resolution by the Town Council of the Town of Fountain Lake, Arkansas, abandoning and detaching those lands described as Tracts A, B and C to the description of the town boundaries and noted as the "LESS AND EXCEPT" areas, said descriptions being attached hereto and made a part hereof and marked for identification purposes as Exhibit "A".

TED this day of December, 1999.

Attorney for Hot Springs Village Property Owners' Association HOT SPRINGS VILLAGE PROPERTY OWNERS' ASSOCIATION, An Arkansas Non-Profit Corporation

DAVE JOHNSTON General Manager

OOD, SMITH, SCHNIPPER & CLAY
ATTORNEYS AT LAW
SMITH BUILDING
123 MARKET STREET
HOT SPRINGS, ARKANBAS
71901

501/624-1252 FAX 501/624-6553

### **EXHIBIT "A"**

Township 1 South, Range 18 West, Section 20: E½ SE¼; NW SE, NE SW; E½ NW¼; W½ NE¼; Section 22: S½ S½; E½ NW SW; S½ SW NW; Section 24: S½ SE¼; Section 25: NE¼; S½ NW¼; Section 26: NW¼; S½ NE¼; pt. N½ NE¼ "south of river" Section 27: (all) Section 28: E½ E½; North ½ NW¼; NW NE; Section 29: NE NE; Section 33: NE¼ NE¼ NE¼; Section 34: N½ N½; SE¼ S½ NE¼; SE NW; Section 35: W½ NW NW in Garland County, Arkansas.

### LESS AND EXCEPT:

TRACT A: A part of the North Half of the Northwest Quarter of Section 26, Township 1 South, Range 18 West, Garland County, Arkansas, described as follows: Beginning at the Northeast corner of the NW1/4 NW1/4 of said Section 26, and run thence North 87 degrees 50 minutes 36 seconds West along the North line of said NW1/4 NW1/4, 317.00 feet; thence South 01 degree 29 minutes 49 seconds West 1397.09 feet to the North Right-of-Way of Arkansas State Highway No. 5; thence South 80 degrees 38 minutes 42 seconds East along the said North Right-of-Way 702.00 feet; thence North 01 degree 44 minutes 58 seconds East 855.01 feet; thence South 87 degrees 50 minutes 36 seconds East 410.00 feet to the West line of a road; thence North 01 degree 44 minutes 58 seconds East along the said West line of road, 419.99 feet; thence North 87 degrees 50 minutes 36 seconds West, 410.00 feet; thence North 01 degree 44 minutes 58 seconds East, 210.00 feet to the North line of said N½ NW1/4; thence North 87 degrees 50 minutes 36 seconds West along the said North line, 385.00 feet to the Point of Beginning.

TRACT B: A part of the Northeast Quarter of Section 26, Township 1 south, Range 18 West, Garland County, Arkansas, being located on the North side of Arkansas State Highway No. 5, described as follows: Beginning at the Northwest corner of the said NE½ of Section 26, and run thence South 02 degrees 09 minutes 13 seconds West along the West line of said NE¼, 1321.27 feet; thence South 87 degrees 46 minutes 54

seconds East, 561.64 feet; thence South 02 degrees 28 minutes 29 seconds West, 123.59 feet; thence South 87 degrees 49 minutes 19 seconds East, 344.94 feet; thence North 02 degrees 29 minutes 49 seconds East, 525.00 feet; thence North 87 degrees 49 minutes 19 seconds West, 42.99 feet; thence North 20 degrees West, 219.00 feet; thence North 10 degrees 20 minutes West, 210.00 feet; thence South 78 degrees East, 200.00 feet to a creek; thence along said creek to a point located 1600.00 feet South of the Northeast corner of said Section 26; thence North 02 degrees 09 minutes 24 seconds East along the East line of said Section 26, 1600.00 feet to the Northeast corner of said Section 26; thence North 87 degrees 50 minutes 36 seconds West along the North line of said Section 26, 1816.72 feet; thence South 10 degrees 47 minutes 23 seconds East, 112.06 feet; thence South 65 degrees 02 minutes 38 seconds West, 181.16 feet; thence North 53 degrees 08 minutes 14 seconds West, 257.42 feet; thence North 40 degrees 41 minutes 01 seconds West, 62.06 feet to the North line of said Section 26; thence North 87 degrees 49 minutes 03 seconds West, 470.57 feet to the Point of Beginning.

TRACT C: All of the Northeast Quarter, also the North Half of the Southeast Quarter, also the North Half of the Northwest Quarter, also the Southeast Quarter of the Northwest Quarter, also the Northeast Quarter of the Southwest Quarter and part of the Southwest Quarter of the Northwest Quarter and part of the Northwest Quarter of the Southwest Quarter all in Section 22, Township 1 South, Range 18 West, Garland County, Arkansas, described as follows: Beginning at the Northwest corner of said Section 22 and run thence South 05 degrees 03 minutes 20 seconds West along the West line of said Section 22, 3900.79 feet; thence South 76 degrees 04 minutes 29 seconds East along the South line of Rincon Subdivision, 659.16 feet; North 05 degrees 24 minutes 42 seconds East along the East line of said Rincon Subdivision, 1597.33 feet; thence North 84 degrees 27 minutes 24 seconds West, 88.20 feet; thence North 02 degrees 10 minutes 04 seconds East, 670.68 feet to the South line of Casino Subdivision; thence South 85 degrees 26 minutes 24 seconds East along the South line of said Casino Subdivision, 594.01 feet; thence South 02 degrees 16 minutes 06 Seconds West, 680.80 feet; thence South 84

DOD, SMITH, SCHNIPPER & CLAY

ATTORNEYS AT LAW
SMITH BUILDING
123 MARKET STREET
HOT SPRINGS, ARKANSAS
71901
501/624-1252

FAX 501/624-6553

degrees 27 minutes 24 seconds East, 150.00 feet to the West line of Remolino Subdivision; thence South 05 degrees 33 minutes 13 seconds West along the West line of Remolino Subdivision, 1627.10 feet; thence South 89 degrees 38 minutes 01 seconds East along the South line of said Remolino Subdivision and Cardenal Subdivision, 4060.03 feet to the East line of said Section 22; thence North 03 degrees 58 minutes 08 seconds East along the East line of said Section 22, 3973.10 feet to the Northeast corner of said Section 22; thence North 87 degrees 50 minutes 17 seconds West along the North line of said Section 22, 5280.00 feet, more or less, to the Point of Beginning.

SMITH BUILDING
123 MARKET STREET
HOT SPRINGS, ARKANBAS
71901
-501/624-1252

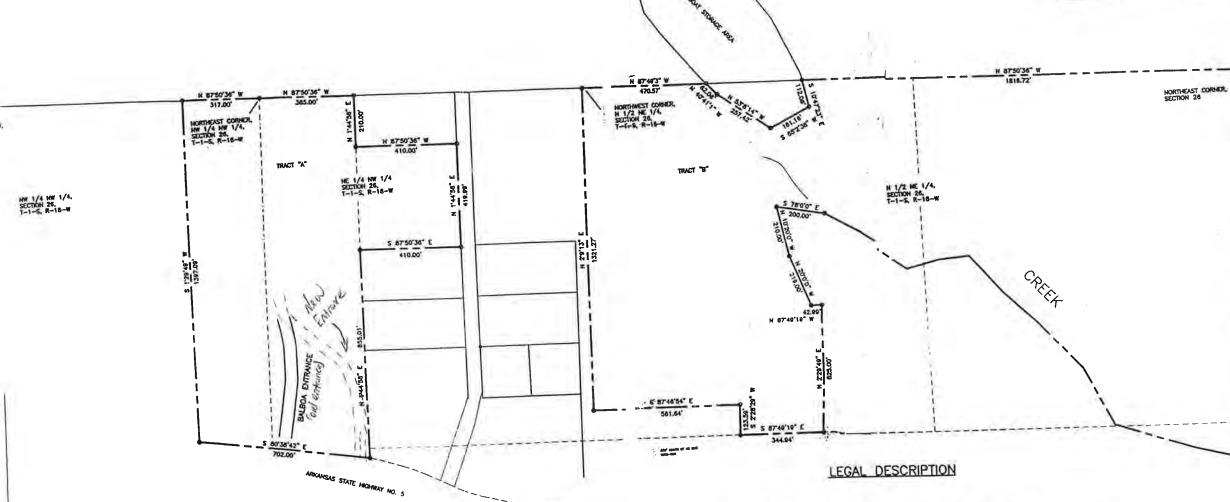
FAX 501/624-6553

FILED

DEC 20 1999

SHARON PRIEST SECRETARY OF STATE

BY



TRACT "A":

A PART OF THE NORTH HALF OF THE NORTHWEST QUARTER OF SECTION 26, TOWNSHIP 1 SOUTH, RANGE 18 WEST, GARLAND COUNTY, ARKANSAS, DESCRIBED AS FOLLOWS; BEGINNING AT THE NORTHEAST CORNER OF THE NW 1/4 NW 1/4 OF SAID SECTION 26, BROWN THENCE NORTH 67 DEG. 50/MIN. 36 SEC. WEST, ALONG THE NORTH LINE OF SAID NW 1/4, 317.00 FEETY THENCE SOUTH 01 DEG. 29 MIN. 49 SEC. WEST, 1397.09 FEET TO THE NORTH RIGHT OF WAY OF ARKANSAS STATE HIGHWAY NO. 5:V THENCE SOUTH 80 BEG. 38 MIN. 42 SEC. EAST, ALONG THE SAID NORTH RIGHT OF WAY, 702,00 FEET; THENCE NORTH 01 DEG. 44 MIN. 58 SEC. EAST, 855.01 FEETY WAY, 702,00 FEET; THENCE NORTH 01 DEG. 44 MIN. 58 SEC. EAST, ALONG THE SAID WEST LINE OF A ROAD; THENCE NORTH 01 DEG. 44 MIN. 58 SEC. EAST, ALONG THE SAID WEST LINE OF ROAD, 419.99 FEET; THENCE NORTH 87 DEG. 50 MIN. 36 SEC. WEST, 410.00 FEET TO THE NORTH LINE OF THENCE NORTH 01 DEG. 44 MIN. 58 SEC. EAST, 210.00 FEET TO THE NORTH LINE OF SAID N 1/2 NW 1/4; THENCE NORTH 87 DEG. 50 MIN. 36 SEC. WEST, ALONG THE SAID NORTH LINE, 385.00 FEET TO THE POINT OF BEGINNING.

TRACT "B":

A PART OF THE NORTHEAST QUARTER OF SECTION 26, TOWNSHIP 1 SOUTH, RANGE 18 WEST, A PART OF THE NORTHEAST QUARTER OF SECTION 26, TOWNSHIP 1 SOUTH, RANGE 18 WEST, GARLAND COUNTY, ARKANSAS, BEING LOCATED ON THE NORTH SIDE OF ARKANSAS STATE HIGHWAY NO. 5, DESCRIBED AS FOLLOWS: BEGINNING AT THE NORTHWENER OF THE HIGHWAY NO. 5, DESCRIBED AS FOLLOWS: BEGINNING AT THE NORTHWENER OF THE HIGHWAY NO. 5, DESCRIBED AS FOLLOWS: BEGINNING AT THE NORTHWENER OF THE HIGHWAY NO. 5, DESCRIBED AS FOLLOWS: BEGINNING AT THE NORTHER OF DEG. 49 MIN. 10 SEC. WEST, SEC. 69 MIN. 10 SEC. WEST, 123.59

SEC. 29 MIN. 49 SEC. EAST, 525.00 FEET, THENCE NORTH 87 DEG. 49 MIN. 19 SEC. DEG. 29 MIN. 49 SEC. EAST, 525.00 FEET, THENCE NORTH 87 DEG. 49 MIN. 19 SEC. 20 MIN. WEST, 210.00 FEET, THENCE SOUTH 78 DEG. EAST, 200.00 FEET TO A CREEK, 20 MIN. WEST, 210.00 FEET, THENCE SOUTH 78 DEG. EAST, 200.00 FEET TO A CREEK, 20 MIN. WEST, 210.00 FEET, THENCE SOUTH 78 DEG. EAST, 200.00 FEET TO THE NORTHEAST THEOE ALONG SAID CREEK TO A POINT LOCATED 1600.00 FEET SOUTH OF THE NORTHEAST CORNER OF SAID SECTION 26, THENCE NORTH 02 DEG. 09 MIN. 24 SEC. EAST, ALONG THE NORTH MEO OF SAID SECTION 26, THENCE NORTH 05 DEG. 50 MIN. 36 SEC. WEST, ALONG THE NORTH MEO OF SAID SECTION 26, 1816.72 FEET; THENCE SOUTH 10 DEG. 47 MIN. 23 SEC. EAST, 112.06 SAID SECTION 26, MEST, 257.42 FEET; THENCE NORTH 40 DEG. 41 MIN. 01 SEC. WEST, 62.06 FEET TO THE NORTH LINE OF SAID SECTION 26; THENCE NORTH 87 DEG. WEST, 62.06 FEET TO THE NORTH LINE OF SAID SECTION 26; THENCE NORTH 87 DEG. WEST, 62.06 FEET TO THE NORTH LINE OF SAID SECTION 26; THENCE NORTH 87 DEG. WEST, 62.06 FEET THENCE NORTH 87 DEG.

SCALE DRAWN BY: JCW JOB NO.

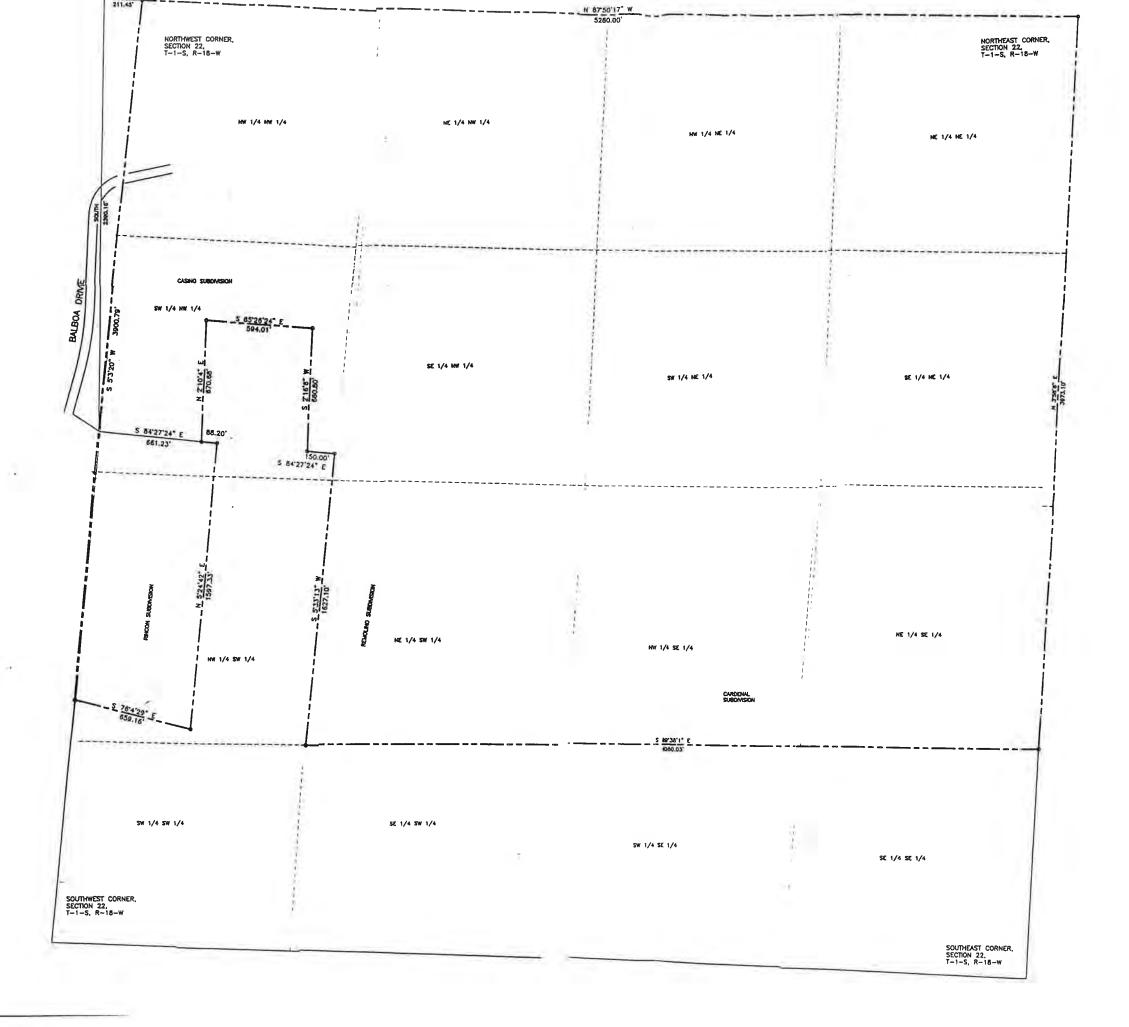
HOT SPRINGS VILLAGE PROPERTY OWNERS ASSOCIATION.

WILLIAMS LAND SURVEYING

0 40 100 200

DATE: 11-11-99 SHEET 1 OF 1

P091599F





DEC 20 1999

SHARON PRIEST SECRETARY OF STATE

#### EGAL DESCRIPTION

LL OF THE MORTHEAST QUARTER, ALSO THE MORTH HALF OF THE SOUTHEAST MARTER, ALSO THE MORTH HALF OF THE MORTHMEST QUARTER, ALSO THE MORTHMEST QUARTER, ALSO THE MORTHMEST QUARTER, ALSO THE MORTHMEST QUARTER AND PART OF THE MORTHMEST QUARTER AND PART OF MORTHMEST QUARTER AND PART OF MORTHMEST QUARTER AND PART OF MORTHMEST QUARTER OF SAID SECTION 22 THENCE MORTHMEST QUARTER OF SAID SECTION 22 THENCE MORTHMEST QUARTER OF SAID SECTION 22 THENCE MORTHMEST QUARTER AND PART OF THE MORTHMEST QUARTER OF SAID SECTION 22 THENCE MORTHMEST QUARTER OF SAID SECTION 22 THENCE MORTHMEST QUARTER AND THE MORTHMEST QUARTER OF SAID SECTION 22 THENCE MORTHMEST QUARTER AND THE MORTHMEST QUARTER OF SAID SECTION 22 THENCE MORTHMEST QUARTER AND THE MORTHMEST QUARTER OF SAID SECTION 22 THENCE MORTHMEST QUARTER AND THE MORTHMEST QUARTER OF SAID SECTION



	HOT SPRINGS VILLAGE PROPERTY OWNERS ASSOCIATION		1" = 250
			DRAWN B
			JOB NO. PO9159
			DATE:
	WILLIAMS LAND SURVEYING	11721 SAMPLES RO. ALTOHOGE, AL. 72002 (501)754-3646	SHEET 1 OF