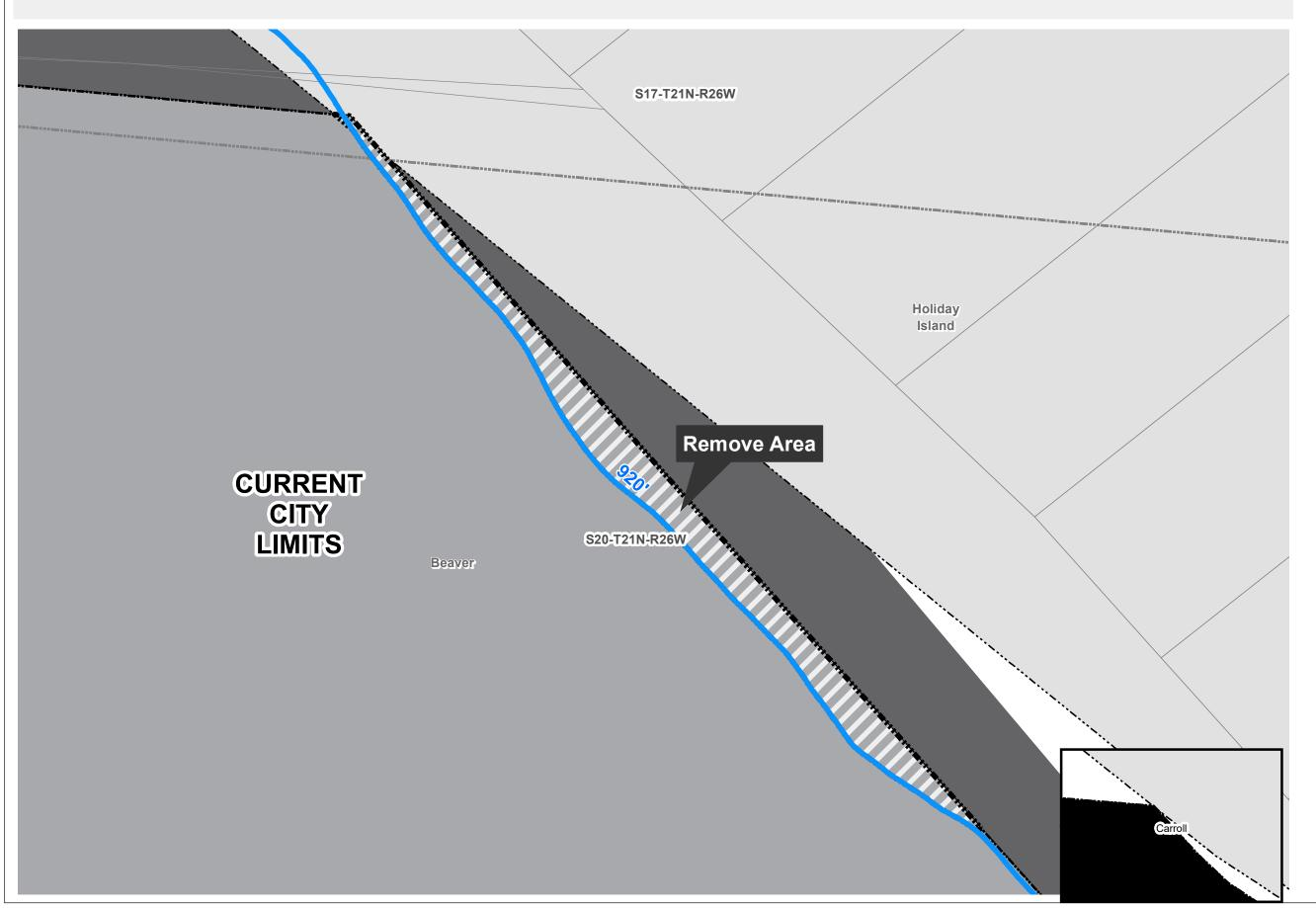
## Boundary Correction: City of Beaver February 2021

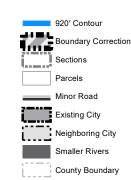


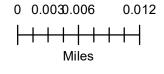
City: Beaver Mayor: Ann Shoffit

Arkansas Code 14-40-101.

Before an entity undertakes an annexation, consolidation, or detachment proceeding under this chapter, the entity shall coordinate with the Arkansas Geographic Information Systems Office for preparation of legal descriptions and digital mapping for the relevant annexation, consolidation, and detachment areas.

The map contained herein, is evidence, the entity has met requirements of Act 914 of 2015









AMED ADA

## MINUTES OF MEETING OF TOWN COUNCIL OF THE TOWN OF BEAVER, ARK. 8/4/83

The Town Council of the Town of Beaver, Arkansas, met at 7:30 P.M., Thursday, August 4, 1983, at the Fire Dept/Community Bldg., for a special meeting to accept and approve the Order of Carroll County Judge Gaylord Farmer, dated June 27, 1983, and other matters relating to personnel.

The meeting was called to order by Mayor Thomas R. Thomas, presiding officer. On Roll Call the following members answered:

Aldermen Raymond E. Baldridge, Lorena Durland, Edwin A. Reitz, Homer B. Rutter, Ray A. Benge; Mayor Thomas R. Thomas; Clerk Recorder, Flora Mae Fitzsimmons. Present 7. Absent O. A quorum was declared.

Upon motion duly made by Raymond E. Baldridge, seconded by Homer B. Rutter and unanimously passed, the Beaver Council accepted and approved the Order of Carroll County Judge Gaylord Farmer, dated June 27, 1983 (No. C 83-5), relating to approval of the annexation of additional territory to the Town of Beaver after hearing evidence pro and con at a public hearing on June 21, 1983, and it was ordered that such Order Approving Annexation with appropriate documents be recorded and filed with the Secretary of State of the State of Arkansas and the County Clerk of Carroll County, Arkansas, instanter, and that the lands described as follows in the Petition be and are hereby annexed:

Being a part of Section 20, Township 21 North, Range 26 West, Carroll County, Arkansas, beginning at the Northwest corner of said Section 20; thence South along the West line of said Section to the West quarter corner; thence South along said West line to the SW corner of the NW¼ of the SW½ of said Section; thence East along the South line of said NW½SW¼ to the SE corner of said NW½SW½; thence East along the South line of the NE¼SW¼ to the intersection of said line with 920 foot contour line on the East side of Table Rock Lake/White River; thence with said 920 foot contour line Northeasterly, thence Northerly, thence Northwesterly to the intersection of said 920 foot contour line with the North line of Section 20; thence West along said Section line to the Point of Beginning.

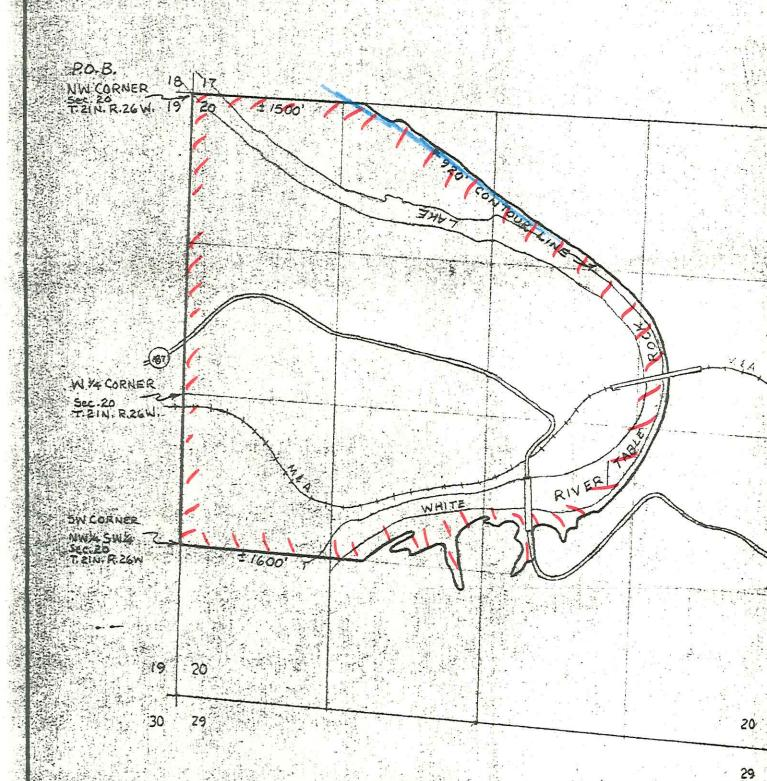
New business regarding personnel was discussed in executive session.

Meeting adjourned at 9:00 P.M.

lora Mae Fitzsimplons,

Clerk-Recorder

Thomas R. Thomas, Mayor



NOTE: This plat was made from corps of engineers Data.

There was not a survey made at this time, and this plat is only for the use of the city of BEAVER ARK.