

Arkansas Secretary of State

MARK MARTIN

May 29, 2018

The Honorable Margaret Darter Faulkner County Clerk 801 Locust St Conway, AR 72034

Re: City of Conway Annexation Ordinance O-18-19

Dear Ms. Darter,

This letter acknowledges receipt and filing of the following notice of municipal boundary change by the Office of the Secretary of State:

Filing Type: Annexation pursuant to A.C.A § 14-40-609 (petition by 100% of the landowners)Effective Date: 05/23/2018 (default)County: FaulknerCity: ConwayCity Ordinance: 0-18-19County Court Order: CC-17-01Filed 01/31/2018Hon. Jim B. Baker, Faulkner County Judge

A file marked copy of the ordinance, court order and exhibits submitted to our Office are enclosed. By copy of this letter (and its enclosures), the Secretary of State hereby notifies the appropriate mapping authorities for Arkansas. Please retain these copies as official record of the filing of the municipal boundary change by the Arkansas Secretary of State.

If you have any questions or concerns regarding this pending filing, please contact our office at 501-682-3401.

Sincerely,

Cynthia Fisher Arkansas Secretary of State Legal Division 500 Woodlane St, Room 256 Little Rock, AR 72201 501-682-3401

cc: Arkansas Geographic Information Systems Office (w/ encl)
 Arkansas Highway and Transportation Department Mapping Department (w/ encl)
 Department of Finance and Administration (w/encl)
 Arkansas Public Service Commision (w.encl)
 UALR Institution for Economic Advancement (w/encl)
 Tom-Tom (w/encl)
 Mr. Michael Garrett, Conway City Clerk (w/encl)



Mark Martin State Capitol 500 Woodlane Ave Suite 256 • Little Rock, AR 72201-1094

Municipal Boundary Change Form

County:	City/Town:
City Ordinance/Resolution No: 018-19	Date approved:
County Court Case No:	Date of Order: 34
Туре: (Choose from the list of Arkansas	s Code Sections located on the back)
Date Change Effective:	
For Circuit Court Challenge: Date Filed:	Upheld Overturned Other (attach explanation)
Initiating party:	cipal Governing Body State Other
Supporting Documentation attached (check all that apply	
File marked copy of City Ordinance/Resolution (not	
File marked copy of County Court Order (not require	
Proof of Publication for all Legal Notices (Hearing, E	
Copy of Arkansas GIS approved printed map and ce File marked copy of Petition Part or File marked co	opy of the certified special election results (<i>if applicable</i>)
File marked copy of Complaint and final Circuit Cou	
Municipal Contact:	
Name: Mr. Michael Carrett	Title: Concerency County Clerk
Street Address: 1201 Clark St.	
City:	St: <u>AR</u> Zip code: <u>72032</u>
City/County Official:	
Signature: Caral Watters, B.C.	Title: Deputy County Clerk
Date: 5-18-18	
(Complete one form for each ordinance/resolution and attach it as a Arkansas Secretary of State, 500 Woodlan	cover page to the supporting document set. Submit the documents to ne Ave, Suite 256, Little Rock, AR 72201-1094)
Office of the Arkansas Secretary of State use only	FILED
	MAY 29 2018
Received by: Gynthia Fisher	A

Arkansas Secretarv of State

Clerk's Certificate

STATE OF ARKANSAS COUNTY OF FAULKNER

I, Margaret Darter, County Clerk of Faulkner County, Arkansas, do hereby certify that the foregoing pleadings are a true and correct copy of the original documents filed in my office in case no. CC = [7 - 0]

Witness my hand and seal as such Clerk on this 18 day of 77a, 2018.

Margaret Darter FAULKNER COUNTY CLERK By <u>CWatters</u>, D.C.









CERTIFICATE OF RECORD FAULKNER CO, AR FEE \$25.00 RECORDED: 03-05-2018 03:54:37 PM CRYSTAL TAYLOR CIRCUIT CLERK BY: DIANA VARNER, D.C. ORDINANCE

3 Pages

City of Conway, Arkansas Ordinance No. <u>O-18-19</u>

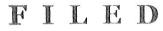
A ORDINANCE ACCEPTING THE ANNEXATION OF CERTAIN LANDS COMPRISED OF 51.72 ACRES LOCATED EAST OF HIGHWAY 25 IMMEDIATELY NORTH OF NORTH WOODS ESTATES PUD, TO THE CITY OF CONWAY, FOR OTHER PURPOSES:

NOW, THEREFORE, BE IT ORDAINED BY THE CITY COUNCIL OF THE CITY OF CONWAY, ARKANSAS THAT:

Section 1: That the City of Conway, Arkansas, hereby accepts the hereinafter described territory, annexed to said City by order of the County Court of Faulkner County, Arkansas heretofore entered on January 31, 2018 and said territory being situated in Faulkner County, Arkansas, shall be a part of the City of Conway and shall be rezoned A-1 and described as follows:

Being a part of the NE1/4 and part of the NW1/4 SE1/4 and part of the SE1/4 NW1/4 all in Section 25, T-06-N, R-14-W, Faulkner County, Arkansas more particularly described as follows:

Commencing at the SW corner of said NE1/4 Section 25, T-06-N, R-14-W; thence \$89°45'35"W, 1034.85 feet to the Easterly right of way of Arkansas State Highway 25; thence continuing along said right of way N08°02'00"W, 9.30 feet; thence N18°01'30"W 126.07 feet; thence N23°43'13"W, 341.40 feet to the center line of Southshore Lane; thence leaving said right of way of Arkansas State Highway 25 and continuing along said center line of Southshore Lane to a point N58°24'06"E, 50.61 feet; thence N41°13'00"E, 45.98 feet; thence N30°37'54"E, 94.09 feet; thence N23°06'30"E, 139.70 feet; thence N37°57'20"E, 48.95 feet; thence N61°31'00"E, 299.55 feet; thence N73°42'00"E, 462.84 feet; thence S74°00'00"E, 573.32 feet; thence leaving said center line North, 514.42 feet to the south boundary of Lake Beaverfork; thence along said boundary line S52°46'55"E, 82.24 feet; thence S14°22'30"E, 87.13 feet; thence S71°02'40"E, 212.65 feet; thence N61°15'00"E, 56.52 feet; thence N73°17'00"E, 32.90 feet; thence leaving said boundary of Lake Beaverfork South, 453.73 feet; to said center line of Southshore Lane; thence N74°00'00"W, 133.40 feet; thence leaving said center line South, 796.06 feet; thence along the South line of said NE1/4 S89°32'04°E, 481.36 feet; thence leaving said South line N45°00'00"E 71.94 feet; thence North 419.04 feet; thence S89°28'12"E, 220. 08 feet; thence South 234.50 feet; S89°28'12"E, 115.70 feet; thence North 234.50 feet; S89°28'12"E, 116.40 feet; thence N00°04'37"W, 44.68 feet; thence S89°19'00"E, 213.40 feet; thence N83°08'09"E, 220.42 feet; thence South, 537.00 feet to the South line of said NE1/4; thence continuing along said South line West, 591.10 feet to the SW corner of the E1/2 NE1/4 Section 25; thence N89°32'04"W along the South line of the W1/2 NE1/4, 260.00 feet; thence leaving said South line S00°06'45"E, 311.72 feet; thence N89°47'40"W, 800.00 feet; thence N00°12'34"E, 315.33 feet to the South line of said NE1/4; thence continuing along said South line N89°32'04"W, 260.00 feet to the point of beginning, having an area of 51.72 acres more or less.



MAY 29 2018

Arkansas Secretary of State And that the above described lands and territory be, and the same hereby are, declared to be a part of the City of Conway, Faulkner County, Arkansas.

Section 2: That the City of Conway hereby accepts the following section of street for the purpose of providing street frontage for the issuance of building permits, but NOT as public street for maintenance.

The portion of Southshore Drive that fronts upon the above described property

Section 3: From and after this date, all inhabitants residing within and upon the hereinabove described lands and territory shall have and enjoy all the rights and privileges of, and be subject to all the laws, rules, ordinances, limitations and regulations imposed upon the inhabitants within the original limits of said City of Conway, Arkansas, and for voting purposes, said lands are hereby assigned to and designated as part of Ward 2 of the City of Conway, Arkansas.

Section 4: It is hereby ascertained and declared that it is necessary for the protection and preservation of the public health and safety that the foregoing ordinance shall take effect and be in force from and after its passage and publication.

PASSED this 13th day of February, 2018.

Approved:

Mayor Bart Castleberry

Attest:

Michael O. Garrett

City Clerk/Treasurer





CERTIFICATE

STATE OF ARKANSAS COUNTY OF FAULKNER CITY OF CONWAY

*

I, Michael Garrett, the duly elected, qualified, and acting: Clerk-Treasurer of the City of Conway, Arkansas, do hereby certify that the attached and foregoing is a true and correct copy of an ordinance presented to the City Council of the City of Conway, Arkansas, at a meeting of that body held on the 13th day of February, 2018 same is duly recorded in the minutes of meeting of said Council.

Witness, my hand, and seal of the City of Conway, Arkansas this 20th day of February, 2018.

CITY CLERK-TREASURER OF THE Seal - 33 CIT AR

JAN 3 1 2018

IN THE COUNTY COURT OF FAULKNER COUNTY, ARKAMARSARET DARTER FAULKNER COUNTY CLERK BY CWalters DC Jim Hawks, Petitioner

No. 2017-01

AMENDED ORDER

Comes now before the Court is the above-styled case and after having been presented all the facts and circumstances and having considered the relevant laws, this Court finds and orders the following:

- 1. A petition for annexation was filed on or about August 24, 2017 and was thereafter amended.
- 2. All appropriate signatures were affixed to the Petition, as required by A.C.A. 14-40-609.
- 3. The petition and associated information was advertised in the newspaper of general circulation one time per week for three consecutive weeks.
- 4. The proposed site to be annexed was adequately described in the Petition and Amended Petition and further displayed a map of the proposed site to be annexed.
- 5. The appropriate documentation was provided under A.C.A. 14-40-609.
- 6. Based on the above premises, the Petitioner's prayer is right and proper.

WHEREFORE, this Court finds that an area of 51.72 acres, more particularly described by Tim Tyler in the attached document should be, and hereby is, released for annexation into the City of Conway.

IT IS SO ORDERED.

in B. Baber IM B. BAKER

HØN. JIM B. BAKER Kaulkner County Judge

Dated 1/31/18

L E DH

MAY 292018

Arkansas Secretary of State



ARKANSAS GIS OFFICE

August 24, 2017

Ms. Brittany Daniel Administrative Assistant The Tyler Group 240 Skyline Drive, Suite 3000 Conway, AR 72032

RE: City of Conway Annexation Coordination Requirement

Ms. Daniel,

Thank you for coordinating with our office as you seek to annex the "Hawks" property into the City of Conway, AR. This letter represents confirmation that you have properly coordinated with our office (Arkansas GIS Office) as specified in § 14-40-101 (Act 914 of 2015) of the 90th General Assembly.

Our office will wait completion of any additional steps necessary for the proposed boundary change, which normally comes from the Arkansas Secretary of State Elections Division after any appropriate filing by your County Clerk.

Thank you,

AL

Jennifer Wheeler, GIS Analyst /jjw

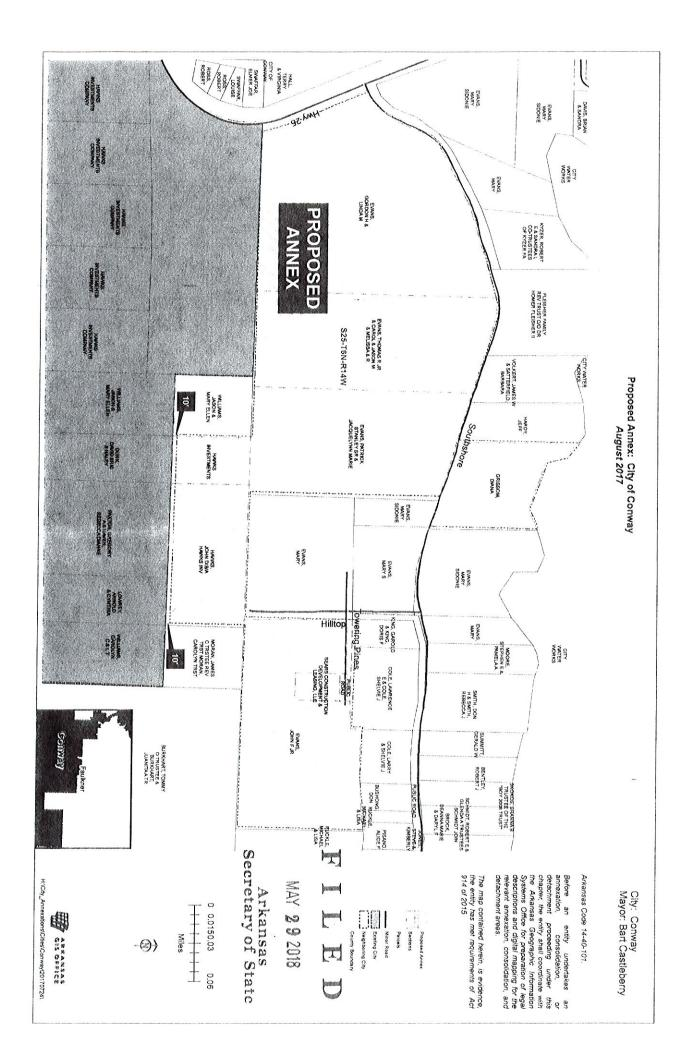
ILED F

MAY 2 9 2018

Arkansas Secretary of State

Attachments: GIS Office Map of Proposed Annexation Revised legal description Secretary of State Municipal Change Checklist

H:\City_Annexations\Cities\Conway\20170724\Doc\20170816_Conway_Annexation_Coordination_Letter.docx ARKANSAS GIS OFFICE · 1 CAPITOL MALL SUITE 6D · LITTLE ROCK · ARKANSAS · 72201 PHONE (501) 682-2767 · www.gis.arkansas.gov · FAX (501) 682-6077



[Sample Petition for Annexation to be submitted to the County Court of Faulkner County, Arkansas.

Final copy should be typewritten]

	A D deserves	
(Name) Jim Hawks		
(Name) <u>Jim Hawks</u> No. <u>CC - F - O</u>	2017 AUG 24	AM 10: 00

PETITION OF ANNEXATION

for its petition for annexation

FILED

MARGARET DARTER

AULKNER COUNTY CLERK

AY

ip lands unto

DC

the City

Jim Hawks

of Conway, Arkansas, states:

1. Petitioner is the owner of the following described lands in Faulkner County, Arkansas: [enter legal description]

Being a part of the NE1/4 and part of the NW1/4 SE1/4 and part of the SE1/4 NW1/4 all in Section 25, T-06-N, R-14-W, Faulkner County, Arkansas more particularly described as follows: Commencing at the SW corner of said NE1/4 Section 25, T-06-N, R-14-W; thence S89°45'35"W, 1034.85 feet to the Easterly right of way of Arkansas State Highway 25; thence continuing along said right of way N08°02'00"W, 9.30 feet; thence N18°01'30"W 126.07 feet; thence N23°43'13"W, 341.40 feet to the center line of Southshore Lane; thence leaving said right of way of Arkansas State Highway 25 and continuing along said center line of Southshore Lane to a point N58°24'06"E, 50.61 feet; thence N41°13'00"E, 45.98 feet; thence N30°37'54"E, 94.09 feet; thence N23°06'30"E, 139.70 feet; thence N37°57'20"E, 48.95 feet; thence N61°31'00"E, 299.55 feet; thence N73°42'00"E, 462.84 feet; thence S74°00'00"E, 573.32 feet; thence leaving said center line North, 514.42 feet to the south boundary of Lake Beaverfork; thence along said boundary line S52°46'55"E, 82.24 feet; thence S14°22'30"E, 87.13 feet; thence S71°02'40"E, 212.65 feet; thence N61°15'00"E, 56.52 feet; thence N73°17'00"E, 32.90 feet; thence leaving said boundary of Lake Beaverfork South, 453.73 feet; to said center line of Southshore Lane; thence N74°00'00"W, 133.40 feet; thence leaving said center line South, 796.06 feet; thence along the South line of said NE1/4 S89°32'04"E, 531.40 feet; thence leaving said South line North, 470.32 feet; thence S89°28'12"E, 452.18 feet; thence N00°04'37"W, 44.68 feet; thence S89°19'00"E, 213.40 feet; thence N83°08'09"E, 220.42 feet; thence South, 537.00 feet to the South line of said NE1/4; thence continuing along said South line West, 591.10 feet to the SW corner of the E1/2 NE1/4 Section 25; thence N89°32'04"W along the South line of the W1/2 NE1/4, 260.00 feet; thence leaving said South line S00°06'45"E, 321.72 feet; thence N89°47'40"W, 800.00 feet; thence N00°12'34"E, 325.33 feet to the South line of said NE1/4; thence continuing along said South line N89°32'04"W, 260.00 feet to the point of beginning, having an area of 52.52 acres more or less.

2. Said lands are contiguous to and adjoin lands which are included within the city limits of the City of Conway, Arkansas; said lands are adaptable for residential purposes; an accurate map of said lands is attached to this petition; the limits of the territory to be annexed have been accurately described herein; all other requirements of the law for the annexation of said lands into the City of Conway, Arkansas, have been met; and said lands should be annexed unto the City of Conway, Arkansas, and become part thereof.

WHEREFORE, Petitioner prays that this Court enter its order abandoning unto the City of Conway, Arkansas, for annexation, the aforesaid lands.

All petitioners must sign

Name	Jim Hawks
Address	2111 E. German Ln
City, Stat	e, Zip Conway, AR 72034



240 Skyline Drive, Suite 3000 · Conway, Arkansas 72032 (501) 329-1400 office · (501) 327-3972 Fax

Tim P. Tyler, Arkansas Professional Land Surveyor #1243 Prepared for : Mike Elrod/Jim Hawks Date : July 26, 2016/Revised August 7, 2017 Scale : 1 inch equals 100 feet

THIS IS NOT A SURVEY

Being a part of the NE1/4 and part of the NW1/4 SE1/4 and part of the SE1/4 NW1/4 all in Section 25, T-06-N, R-14-W, Faulkner County, Arkansas more particularly described as follows:

Commencing at the SW corner of said NE1/4 Section 25, T-06-N, R-14-W; thence S89°45'35"W, 1034.85 feet to the Easterly right of way of Arkansas State Highway 25; thence continuing along said right of way N08°02'00"W, 9.30 feet; thence N18°01'30"W 126.07 feet; thence N23°43'13"W, 341.40 feet to the center line of Southshore Lane; thence leaving said right of way of Arkansas State Highway 25 and continuing along said center line of Southshore Lane to a point N58°24'06"E, 50.61 feet; thence N41°13'00"E, 45.98 feet; thence N30°37'54"E, 94.09 feet; thence N23°06'30"E, 139.70 feet; thence N37°57'20"E, 48.95 feet; thence N61°31'00"E, 299.55 feet; thence N73°42'00"E, 462.84 feet; thence S74°00'00"E, 573.32 feet; thence leaving said center line North, 514.42 feet to the south boundary of Lake Beaverfork; thence along said boundary line S52°46'55"E, 82.24 feet; thence S14°22'30"E, 87.13 feet; thence S71°02'40"E, 212.65 feet; thence N61°15'00"E, 56.52 feet; thence N73°17'00"E, 32.90 feet; thence leaving said boundary of Lake Beaverfork South, 453.73 feet; to said center line of Southshore Lane; thence N74°00'00"W, 133.40 feet; thence leaving said center line South, 796.06 feet; thence along the South line of said NE1/4 S89°32'04"E, 531.40 feet; thence leaving said South line North, 470.32 feet; thence S89°28'12"E, 452.18 feet; thence N00°04'37"W, 44.68 feet; thence S89°19'00"E, 213.40 feet; thence N83°08'09"E, 220.42 feet; thence South, 537.00 feet to the South line of said NE1/4; thence continuing along said South line West, 591.10 feet to the SW corner of the E1/2 NE1/4 Section 25; thence N89°32'04"W along the South line of the W1/2 NE1/4, 260.00 feet; thence leaving said South line S00°06'45"E, 311.72 feet; thence N89°47'40"W, 800.00 feet; thence N00°12'34"E, 315.33 feet to the South line of said NE1/4; thence continuing along said South line N89°32'04"W, 260.00 feet to the point of beginning, having an area of 52.34 acres more or less.

Subject to all roadways, easements and reservations that are of record or physically in place.

[Sample Petition for Annexation to be submitted to the County Court of Faulkner County, Arkansas.

Final copy should be typewritten]

(Name) Jim Hawks	T I Las	I have too be	
No. CC17-01 Amended PETITION OF ANNEXATION	2017 AUG 25	AM 9:42	
Jim Hawks for its petition for a the City name of petitioner	innexation of Aertain	IPANAS ERO	
name of petitioner	FAULKNER COL	INTY CLERK	
of Conway, Arkansas, states:	BY AL	2 DC	
Petitioner is the owner of the following described lands in Faulkner County, Arkansas:	01		
[enter legal description]	C		

Being a part of the NE1/4 and part of the NW1/4 SE1/4 and part of the SE1/4 NW1/4 all in Section 25, T-06-N, R-14-W, Faulkner County, Arkansas more particularly described as follows:

Commencing at the SW corner of said NE1/4 Section 25, T-06-N, R-14-W; thence S89°45'35"W, 1034.85 feet to the Easterly right of way of Arkansas State Highway 25; thence continuing along said right of way N08°02'00"W, 9.30 feet; thence N18°01'30"W 126.07 feet; thence N23°43'13"W, 341.40 feet to the center line of Southshore Lane; thence leaving said right of way of Arkansas State Highway 25 and continuing along said center line of Southshore Lane to a point N58°24'06"E, 50.61 feet; thence N41°13'00"E, 45.98 feet; thence N30°37'54"E, 94.09 feet; thence N23°06'30"E, 139.70 feet; thence N37°57'20"E, 48.95 feet; thence N61°31'00"E, 299.55 feet; thence N73°42'00"E, 462.84 feet; thence S74°00'00"E, 573.32 feet; thence leaving said center line North, 514.42 feet to the south boundary of Lake Beaverfork; thence along said boundary line S52°46'55"E, 82.24 feet; thence S14°22'30"E, 87.13 feet; thence S71°02'40"E, 212.65 feet; thence N61°15'00"E, 56.52 feet; thence N73°17'00"E, 32.90 feet; thence leaving said boundary of Lake Beaverfork South, 453.73 feet; to said center line of Southshore Lane; thence N74°00'00"W, 133.40 feet; thence leaving said center line South, 796.06 feet; thence along the South line of said NE1/4 S89°32'04"E, 531.40 feet; thence leaving said South line North, 470.32 feet; thence S89°28'12"E, 452.18 feet; thence N00°04'37"W, 44.68 feet; thence S89°19'00"E, 213.40 feet; thence N83°08'09"E. 220.42 feet; thence South, 537.00 feet to the South line of said NE1/4; thence continuing along said South line West, 591.10 feet to the SW corner of the E1/2 NE1/4 Section 25; thence N89°32'04"W along the South line of the W1/2 NE1/4, 260.00 feet; thence leaving said South line S00°06'45"E, 311.72 feet; thence N89°47'40"W, 800.00 feet; thence N00°12'34"E, 315.33 feet to the South line of said NE1/4; thence continuing along said South line N89°32'04"W, 260.00 feet to the point of beginning, having an area of 52.34 acres more or less.

Subject to all roadways, easements and reservations that are of record or physically in place.

1.

2. Said lands are contiguous to and adjoin lands which are included within the city limits of the City of Conway, Arkansas; said lands are adaptable for residential purposes; an accurate map of said lands is attached to this petition; the limits of the territory to be annexed have been accurately described herein; all other requirements of the law for the annexation of said lands into the City of Conway, Arkansas, have been met; and said lands should be annexed unto the City of Conway, Arkansas, and become part thereof.

WHEREFORE, Petitioner prays that this Court enter its order abandoning unto the City of Conway, Arkansas, for annexation, the aforesaid lands.

All petit	ioners must sign	
Name	Jim Hawks	
Address	2111 E. German Ln	
City, Star By:	te, Zip Conway, AR 72034	

E11 E 11

IN THE COUNTY COURT OF FAULKNER COUN TY ARKANSAS 2018 JAN 25 AM 10: 44

Jim Hawks, Petitioner

No. 2017-01

MARGARET DARTER FAULKNER COUNTY CLERK av KINOLA nc

ORDER

Comes now before the Court is the above-styled case and after having been presented all the facts and circumstances and having considered the relevant laws, this Court finds and orders the following:

- 1. A petition for annexation was filed on or about August 24, 2017.
- 2. All appropriate signatures were affixed to the Petition, as required by A.C.A. 14-40-609.
- 3. The petition and associated information was advertised in the newspaper of general circulation one time per week for three consecutive weeks.
- 4. The proposed site to be annexed was adequately described in the Petition and further displayed a map of the proposed site to be annexed.
- 5. The appropriate documentation was provided under A.C.A. 14-40-609.
- 6. Based on the above premises, the Petitioner's prayer is right and proper.

WHEREFORE, this Court finds that the Petition proposing the subject property's annexation into the City of Conway should be and hereby is GRANTED.

IT IS SO ORDERED.

Jun B. Baber N. JIM B. BAKER

We verify that the above referenced Petition complies with A.C.A. 14-40-609.

Margaret Darter, Cler

Damon Edwards, Assessor



240 Skyline Drive, Suite 3000 · Conway, Arkansas 72032 (501) 329-1400 office · (501) 327-3972 Fax

December 15, 2017

To whom it may concern,

I hereby certify that the attached legal description to the property being considered for annexation into the City of Conway does not create an enclave and is contiguous to the City boundary.

Commencing at the SW corner of said NE1/4 Section 25, T-06-N, R-14-W; thence S89°45'35"W, 1034.85 feet to the Easterly right of way of Arkansas State Highway 25; thence continuing along said right of way N08°02'00"W, 9.30 feet; thence N18°01'30"W 126.07 feet; thence N23°43'13"W, 341.40 feet to the center line of Southshore Lane; thence leaving said right of way of Arkansas State Highway 25 and continuing along said center line of Southshore Lane to a point N58°24'06"E, 50.61 feet; thence N41°13'00"E, 45.98 feet; thence N30°37'54"E, 94.09 feet; thence N23°06'30"E, 139.70 feet; thence N37°57'20"E, 48.95 feet; thence N61°31'00"E, 299.55 feet; thence N73°42'00"E, 462.84 feet; thence S74°00'00"E, 573.32 feet; thence leaving said center line North, 514.42 feet to the south boundary of Lake Beaverfork; thence along said boundary line S52°46'55"E, 82.24 feet; thence S14°22'30"E, 87.13 feet; thence S71°02'40"E, 212.65 feet; thence N61°15'00"E, 56.52 feet; thence N73°17'00"E, 32.90 feet; thence leaving said boundary of Lake Beaverfork South, 453.73 feet; to said center line of Southshore Lane; thence N74°00'00"W, 133.40 feet; thence leaving said center line South, 796.06 feet; thence along the South line of said NE1/4 S89°32'04"E, 481.36 feet; thence leaving said South line N45°00'00"E 71.94 feet; thence North 419.04 feet; thence S89°28'12"E, 220.08 feet; thence South 234.50 feet; thence S89°28'12"E, 115.70 feet; thence North 234.50 feet; thence S89°28'12"E, 116.40 feet; thence N00°04'37"W, 44.68 feet; thence S89°19'00"E, 213.40 feet; thence N83°08'09"E, 220.42 feet; thence South, 537.00 feet to the South line of said NE1/4; thence continuing along said South line West, 591.10 feet to the SW corner of the E1/2 NE1/4 Section 25; thence N89°32'04"W along the South line of the W1/2 NE1/4, 260.00 feet; thence leaving said South line S00°06'45"E, 311.72 feet; thence N89°47'40"W, 800.00 feet; thence N00°12'34"E, 315.33 feet to the South line of said NE1/4; thence continuing along said South line N89°32'04"W, 260.00 feet to the point of beginning, having an area of 51.72 acres more or less.

Tim P. Tyler

APLS #1243



PROOF OF PUBLICATION2 PM 3: 32

STATE OF ARKANSAS COUNTY OF FAULKNER

Account 1000705498 TIM TYLER SURVEYING AND MAPPING 240 SKYLINE DR CONWAY, AR 72032

MARGARET DARTER FAULKNER GOUNTY CLERN DC.

I, Brenda Duvall, do hereby certify that I am the Authorized Agent of the Log Cabin Democrat, a daily newspaper published the city of Conway, Arkansas, and having a bona fide circulation in Faulkner County, Arkansas, that said newspaper has bee published at regular intervals continuously during a period of at least twelve (12) months

Prior to the date of publication of the annexed

...NOTICE OF PUBLIC HEARING.....

.....

and is in all respects eligible and qualified to publish legal notices under the provisions of Act 152 of the 1937 Acts of the Gen Assembly of the State of Arkansas as amended by act 263 of the 1937 Acts of the General Assembly of the State of Arkansa

 Section / Ad #
 Run Date
 Page Placement

 LEGAL NOTICES
 08/25/2017
 B5
 4

 09/01/2017
 B5
 3
 09/08/2017
 B5
 5

3		
AFFIANT: Dendincell		
Subscribed and sworn to this	ember 2017	
Notary Public Eenster Walnuten	NOTARY NOTARY NOTARY MY COMMISSION # 12: EXPIRES: December 13 Faulkner County	357914 3, 2026
My commission expires December 13. 2	Dace L	
Fees for Printing, \$720.80 Cost of Proof,	\$.0.00 Total, \$720.80	0

NOTICE OF PUBLIC HEARING

All owners of real property within the following described territory in Faulkner County, Arkansas are hereby notified that a petition has been filed with the County Judge of Faulkner County, Arkansas purporting to be signed by. Jim Hawks, As owner(s) of real estate within said territory, which petition states that the territory is contiguous to the City of Conway and prays that the territory to be annexed to the City of Conway:

Being a part of the NE1/4 and part of the NW1/4 SE1/4 and part of the SE1/4 NW1/4 all in Section 25, T-06-N, R-14-W, Faulkner County, Arkansas more particularly described as ticularly described as follows: Commencing at the SW corner of said NE1/4 Section 25, T-06-N, R-14-W; thence S89°45'35"W, 1034.85 feet to the Easterly right of way of Arkansas State Highway 25: therea Continuing along 25; thence continuing along s aid right of way NO8 °02'00"W, 9.30 feet; thence N18 °01'30"W 126.07 feet; thence N23°43'13"W, 341.40 feet to the center line of Southshore Lane; thence leaving said right of way of Arkansas State Highway 25 and continuing along said center line of Southshore Lane to a point Southshore Lane to a point N58°24'06"E, 50.61 feet; thence N41°13'00"E, 45.98 feet; thence N30°37'54"E, 94.09 feet; thence N23°06'30"E, 139.70 feet; thence N37°57'20"E, 48.95 feet; thence N61°34'00"E feet; thence N61°31'00"E, 299.55 feet; thence N73°42'00"E, 462.84 feet; thence \$74 ° 00'00"E, 573.32 feet; thence leaving said center line North, 514.42 feet to the south boundary of Lake Beaverfork; thence of Lake Beaverlork, infine along said boundary line \$52°46'55"E, 82.24 feet; vence \$14°22'30"E, 87.13 st; thence \$71°02'40"E, 2,65 feet; thence * 15'00"E, 56.52 feet; e N73* 17'00"E, 32.90 thence leaving said tary of Lake Bea-South, 453.73 feet; enter line of South-Lane; thence 0"W, 133.40 feet; ving said center 796.06 feet; the South line S89° 32'04"E, hence leaving ine North, thence the fast thence N41 13 00 1 feet; thence N30 ° 37'54"E, 94.09 feet; thence N23*06'30"E, 139.70 feet; thence N37*57'20"E, 48.95 feet; thence N61 ° 31'00"E, 299.55 feet; thence N73°42'00"E, 462.84 feet; thence S74°00'00"E, 573.32 feet; thence leaving said center line North, 514,42 feet to the south boundary of Lake Beaverfork; thence along said boundary line 552°46'55"E, 82.24 feet; thence \$14°22'30"E, 87.13 feet; thence S71 °02'40"E, 212 65 feet; thence 164° 15'00"E, 56.52 feet; thence N73° 17'00"E, 32.90 feet; thence leaving said boundary of Lake Beaverfork South, 453.73 feet; to said center line of Southshore Lane; thence N74°00'00"W, 133.40 feet; thence leaving said center line South, 796,06 feet; thence along the South line of said NE1/4 S89*32'04"E, 531.40 feet; thence leaving sald South line North, said South Tine North, 470.32 feet; thence, S89°28'12"E, 452.18 feet; thence N00°04'37"W, 44.68 feet; thence S89°19'00"E, 213.40 feet; thence N83°08'09"E, 220.42 feet; thence South, 537.00 feet to the South Upp of said the South line of said NE1/4; thence continuing along said South line West, 591.10 feet to the SW corner of the E1/2 NE1/4 Section 25; thence N89°32'04"W along the South line of the W1/2 NE1/4, 260.00 feet; thence leaving said South line S00°06'45"E, 311.72 feet; thence N89°47'40"W, 800.00 feet; thence N00°12'34"E, 315.33 feet to the South line of said NE1/4; thence continuing along said South line N89*32'04"W, 260.00 feet to the point of beginning having an area of 52.34 acres more or less.

Subject to all roadways, easements and reservations that are of record or physically in place.

All owners of real property within said territory are advised that a hearing will be held on said petition by the County Judge, 801 Locust Street, at the hour of 9:00 am on October 3, 2017, and that at said meeting, said County Judge will determine whether those signing the same constitute a majority of the real estate owners within said territory and, at said meeting, all owners of real property within said territory who desire will be heard upon the questions.

Margarot Darte



April 27, 2018

Mr. Jason Lyon Asst. Director Planning and Development Geographic Information Systems City of Conway 1201 Oak Street Conway, AR 72032

RE: City of Conway Annexation Coordination Requirement

Mr. Lyon

Thank you for coordinating with our office as you seek to annex property into the City of Conway, AR Ordinance O-18-19. This letter represents confirmation that you have properly coordinated with our office (Arkansas GIS Office) as specified in § 14-40-101 (Act 914 of 2015) of the 90th General Assembly.

Our office will wait completion of any additional steps necessary for the proposed boundary change, which normally comes from the Arkansas Secretary of State Elections Division after any appropriate filing by your County Clerk.

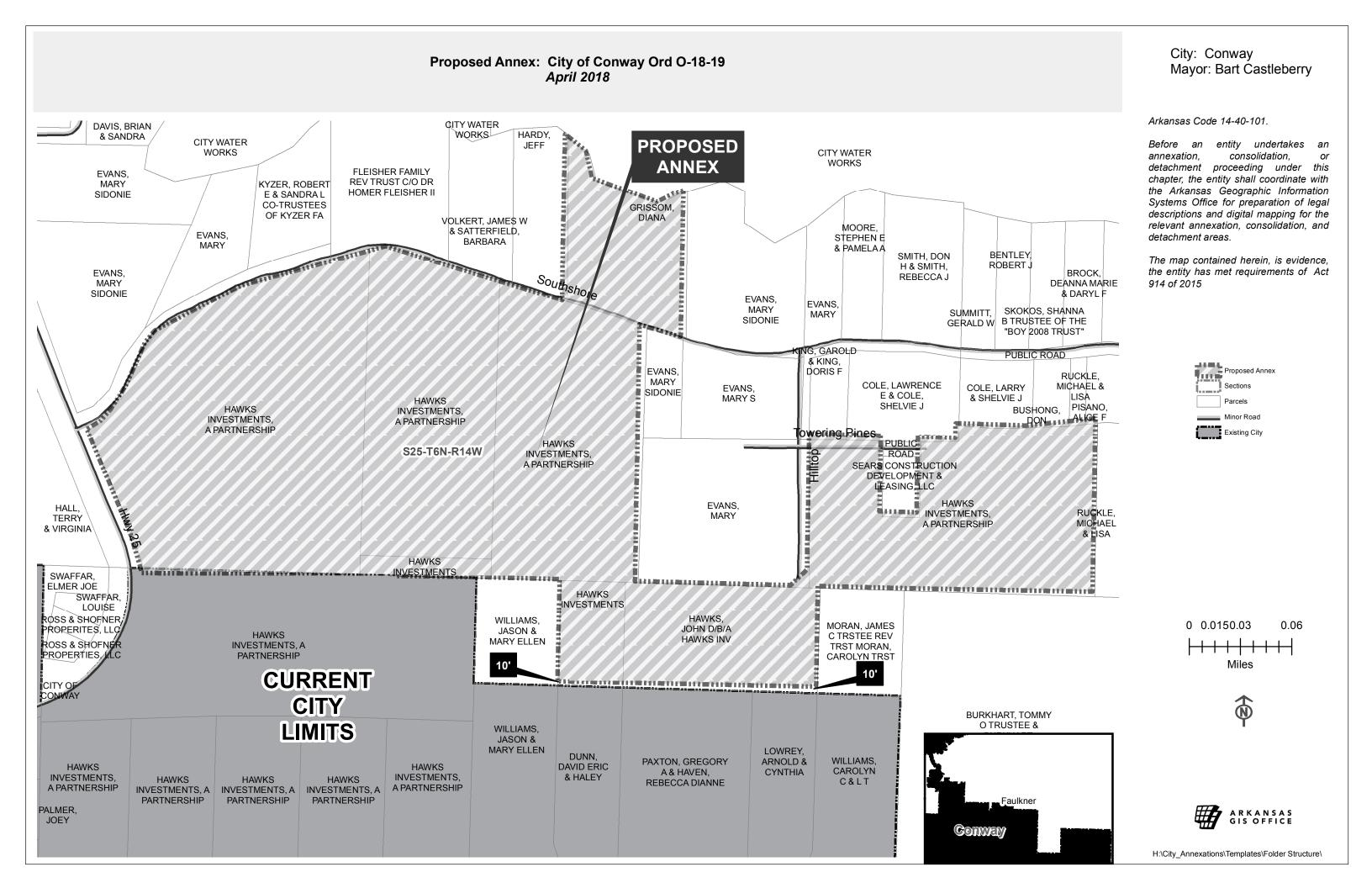
Thank you,

Jennifer Wheeler, GIS Analyst /jjw

Attachments: GIS Office Map of Proposed Annexation Legal Description Secretary of State Municipal Change Checklist

 $H:\City_Annexation_\Cordination_Letter_OrdO_18_19.docx$

ARKANSAS GIS OFFICE · 1 CAPITOL MALL SUITE 6D · LITTLE ROCK · ARKANSAS · 72201 PHONE (501) 682-2767 · www.gis.arkansas.gov · FAX (501) 682-6077





L201803420 CERTIFICATE OF RECORD FAULKNER CO, AR FEE \$25.00 RECORDED: 03-05-2018 03:54:37 PM CRYSTAL TAYLOR CIRCUIT CLERK BY: DIANA VARNER, D.C. ORDINANCE

3 Pages

City of Conway, Arkansas Ordinance No. <u>0-18-19</u>

A ORDINANCE ACCEPTING THE ANNEXATION OF CERTAIN LANDS COMPRISED OF 51.72 ACRES LOCATED EAST OF HIGHWAY 25 IMMEDIATELY NORTH OF NORTH WOODS ESTATES PUD, TO THE CITY OF CONWAY, FOR OTHER PURPOSES:

NOW, THEREFORE, BE IT ORDAINED BY THE CITY COUNCIL OF THE CITY OF CONWAY, ARKANSAS THAT:

Section 1: That the City of Conway, Arkansas, hereby accepts the hereinafter described territory, annexed to said City by order of the County Court of Faulkner County, Arkansas heretofore entered on January 31, 2018 and said territory being situated in Faulkner County, Arkansas, shall be a part of the City of Conway and shall be rezoned A-1 and described as follows:

Being a part of the NE1/4 and part of the NW1/4 SE1/4 and part of the SE1/4 NW1/4 all in Section 25, T-06-N, R-14-W, Faulkner County, Arkansas more particularly described as follows:

Commencing at the SW corner of said NE1/4 Section 25, T-06-N, R-14-W; thence S89°45'35"W, 1034.85 feet to the Easterly right of way of Arkansas State Highway 25; thence continuing along said right of way N08°02'00"W, 9.30 feet; thence N18°01'30"W 126.07 feet; thence N23°43'13"W, 341.40 feet to the center line of Southshore Lane; thence leaving said right of way of Arkansas State Highway 25 and continuing along said center line of Southshore Lane to a point N58°24'06"E, 50.61 feet; thence N41°13'00"E, 45.98 feet; thence N30°37'54"E, 94.09 feet; thence N23°06'30"E, 139.70 feet; thence N37°57'20"E, 48.95 feet; thence N61°31'00"E, 299.55 feet; thence N73°42'00"E, 462.84 feet; thence S74°00'00"E, 573.32 feet; thence leaving said center line North, 514.42 feet to the south boundary of Lake Beaverfork; thence along said boundary line S52°46'55"E, 82.24 feet; thence S14°22'30"E, 87.13 feet; thence S71°02'40"E, 212.65 feet; thence N61°15'00"E, 56.52 feet; thence N73°17'00"E, 32.90 feet; thence leaving said boundary of Lake Beaverfork South, 453.73 feet; to said center line of Southshore Lane; thence N74°00'00"W, 133.40 feet; thence leaving said center line South, 796.06 feet; thence along the South line of said NE1/4 S89°32'04"E, 481.36 feet; thence leaving said South line N45°00'00"E 71.94 feet; thence North 419.04 feet; thence S89°28'12"E, 220. 08 feet; thence South 234.50 feet; S89°28'12"E, 115.70 feet; thence North 234.50 feet; S89°28'12"E, 116.40 feet; thence N00°04'37"W, 44.68 feet; thence S89°19'00"E, 213.40 feet; thence N83°08'09"E, 220.42 feet; thence South, 537.00 feet to the South line of said NE1/4; thence continuing along said South line West, 591.10 feet to the SW corner of the E1/2 NE1/4 Section 25; thence N89°32'04"W along the South line of the W1/2 NE1/4, 260.00 feet; thence leaving said South line S00°06'45"E, 311.72 feet; thence N89°47'40"W, 800.00 feet; thence N00°12'34"E, 315.33 feet to the South line of said NE1/4; thence continuing along said South line N89°32'04"W, 260.00 feet to the point of beginning, having an area of 51.72 acres more or less.