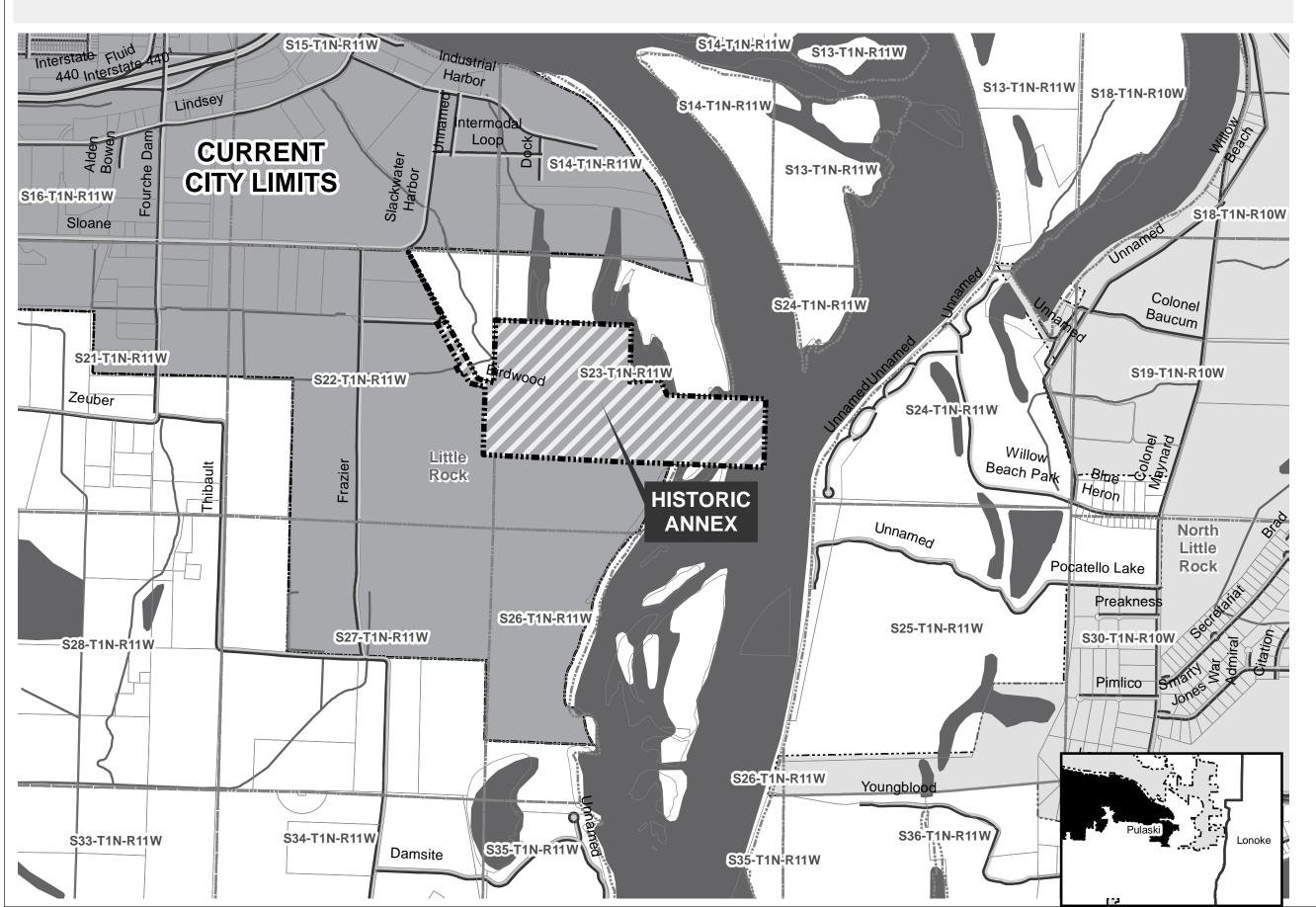
BAS Correction Historic Annex Ord 20,529: City of Little Rock *for Census only - was already in state map




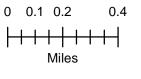
City: Little Rock Mayor: Mark Stodola

Arkansas Code 14-40-101.

Before an entity undertakes an annexation, consolidation, or detachment proceeding under this chapter, the entity shall coordinate with the Arkansas Geographic Information Systems Office for preparation of legal descriptions and digital mapping for the relevant annexation, consolidation, and detachment areas.

The map contained herein, is evidence, the entity has met requirements of Act 914 of 2015









H:\City_Annexations\Cities\Little_Rock\20180801_BAS_Reject\

2012003340 Received: 1/18/2012 2:43:15 PM Recorded: 01/18/2012 02:46:11 PM Filed & Recorded in Official Records of Larry Crane. PULASKI COUNTY CIRCUIT/COUNTY CLERK Fees \$30.00

COUNTY, ARKAN

ORDINANCE NO. 20,529

1

32

follows:

2	Fees \$30.00
3	AN ORDINANCE TO ACCEPT THE FOURCHE CREEK WASTEWATER
4	TREATMENT FACILITY ANNEXATION; TO ADD CERTAIN LANDS
5	TO THE CITY OF LITTLE ROCK, ARKANSAS; AND FOR OTHER
6	PURPOSES.
7	
8	WHEREAS, a petition for voluntary annexation (the "Petition") was filed with the County Clerk of
9	Pulaski County, Arkansas, by the owner of hereinafter designated lands praying that said lands be
10	annexed to and made part of the City of Little Rock, Arkansas; and,
11	WHEREAS, on November 29, 2011, the County Court of Pulaski County, Arkansas, found that the
12	Petition was signed by a majority of the total number of the real property owners of the area to be
13	annexed and by the owners of some 212.5 acres of said area; and,
14	WHEREAS, said lands are contiguous to and adjoining the present corporate limits of the City of
15	Little Rock; and,
16	WHEREAS, an accurate map of said lands has been filed with and made a part of said Petition; and,
17	WHEREAS, proper notice has been given for the time and in the manner prescribed by law; and,
18	WHEREAS, all things pertaining thereto have been done in the manner prescribed by law and that
19	said lands should be annexed to and made part of the City of Little Rock.
20	NOW, THEREFORE, BE IT ORDAINED BY THE BOARD OF DIRECTORS OF THE CITY
21	OF LITTLE ROCK, ARKANSAS:
22	Section 1. The following described territory contiguous and adjoining the City of Little Rock,
23	Arkansas is accepted as annexed to and made a part of the City of Little Rock, Pulaski County, Arkansas,
24	to wit:
25	FOURCHE CREEK WASTEWATER TREATMENT FACILITY ANNEXATION
26	<u>(A-322)</u>
27	LEGAL DESCRIPTION
28	Tract 1
29	All of the S½ of the NW¼, and the N½ of the SW¼ of Section 23, and a part of the S½ of the
30	NE1/4, and the N1/2 of the SE1/4, of Section 22, T-1-N, R-11-W, of the 5th Principal Meridian,
31	Pulaski County, Arkansas (9500 Birdwood Drive), being more particularly described as

1 Commencing at a found PK nail, said PK nail being the NW Corner of the S1/2 of the 2 NE¼ of Section 22; thence S86°48'20"E, to a found ½-inch rebar, said ½-inch rebar also 3 being on the east right-of-way line of Frazier Pike (a 120-foot right-of-way), a distance of 4 59.67 feet, and the Point of Beginning for the land herein described; thence \$87°50'03"E, 5 along the south line of Little Rock Port Industrial Park, a distance of 1546.71 feet to a set ½" 6 rebar with cap; thence S29°12'32"E, along the west right-of-way of the Fourche Island 7 Drainage District #2, (a seventy (70)-foot right-of-way), a distance of 1347.29 feet to a set ½-8 inch rebar with cap; thence continue along said right-of-way, S75°45'30"E, to the west line of 9 the S½ of the NW¼ of Section 23, a distance of 310.33 feet to a set ½-inch rebar with cap; 10 thence N01°33'36"E, along the west line of said S½ of the NW¼, a distance of 1218.61 feet 11 to the NW Corner of the S½ of the NW¼ of Section 23; thence S87°50'15"E, along the North 12 line of the S½ of the NW¼ of Section 23, a distance of 2640.53 feet, to the NE Corner of the 13 S½ of the NW¼ of Section 23; thence S01°33'36"W, along the East line of the S½ of the 14 NW1/4 of Section 23, a distance of 1328.53 feet, to a set 1/2-inch rebar with cap for the SE 15 Corner of the S½ of the NW¼ of Section 23; thence continue S01°33'36"W, along the east line of the N½ of the SW¼ of Section 23, a distance of 1328.29 feet, to a found ½-inch rebar 16 17 with cap being the SE Corner of said N½ of the SW¼ of Section 23; thence N87°40'20"W, 18 2636.25 feet to the SW Corner of said N1/2 of the SW1/4; thence N87°40'20"W, a distance of 19 100.00 feet, to a set ½-inch rebar with cap; thence N01°22'32"E, a distance of 1328.38 feet to 20 a set ½-inch rebar with cap; thence N73°41'19"W, a distance of 286.37 feet, to a found 5/8-21 inch rebar; thence N29°12'32"W, a distance of 239.17 feet, to a found ½-inch rebar with cap; 22 thence S60°47'27"W, a distance of 80.00 feet to a set ½-inch rebar with cap; thence 23 N29°12'32"W, a distance of 200.00 feet to a set 1/2-inch rebar with cap; thence N60°47'27"E, 24 a distance of 80.00 feet to a set 1/2-inch rebar with cap; thence N29°12'32"W, a distance of 25 910.34 feet, to a found ½-inch rebar; thence N87°50'03"W, to a set ½-inch rebar and cap on 26 the east right-of-way of Frazier Pike (a 120-foot right-of-way), a distance of 1471.42 feet; 27 thence N01°33'34"E, along said right-of-way, a distance of 100.03 feet to the Point of

Tract 2

28

29

30

31

32

33

34

All lands lying south of and west of the centerline of Old Fourche Creek being a part of the SW¼ of the NE¼ of Section 23, T-1-N, R-11-W of the 5th Principal Meridian, Pulaski County, Arkansas, being more particularly described as follows:

Beginning containing 7,498,605 square-feet or 172.14 acres, more or less.

Commencing at a found ½-inch rebar with cap, said rebar and cap also being the SE Corner of the N½ of the SW¼ of Section 23, T-1-N, R-11-W, thence N01°33'36"E, along the

west line of the N½ of the SW¼ of Section 23, a distance of 1328.29 feet to a set ½-inch rebar with cap for the SW Corner of the said SW¼ of the NE¼ of Section 23 and the Point of Beginning; thence N01°33'36"E, along said west line of said SW¼ of the NE¼ of Section 23, to a point on the centerline of Old Fourche Creek, a distance of 225.00 feet; thence meandering along said centerline of Old Fourche Creek, the following bearings and distances; S89°25'32"E, a distance of 187.40 feet; N69°13'39"E, a distance of sixty-two (62) feet; thence N86°11'09"E, a distance of 345.70 feet; thence S23°51'14"E, to the South line of the said SW¼ of the NE¼ of Section 23, a distance of 323.90 feet; thence N87°46'33"W, along the South line of the SW¼ of the NE¼ of Section 23, 728.10 feet to the Point of Beginning, said lands contained within the above described tract comprised of approximately 170,737 square-feet or 3.90 acres, more or less.

Tract 3

All lands lying south of and west of the centerline of Old Fourche Creek and all accretions all lying within the N½ of the SE¼ of Section 23, T-1-N R-11-W, of the 5th Principal Meridian, Pulaski County, Arkansas, said N½ of the SE¼ Section 23, being more particularly described as follows:

Beginning at a found ½-inch rebar with cap, for the Point of Beginning, said found ½-inch rebar with cap, also being the SW Corner of the N½ of the SE¼ of Section 23, T-1-N, R-11-W; thence N01°33'36"E, along the west line of the N½ of the SE¼ of Section 23, a distance of 1,328.29 feet to a set ½" rebar and cap for the NW Corner of the N½ of the SE¼ of Section 23; thence S87°46'33"E, along the north line of said N½ of the SE¼, to the NE Corner of the N½ of the SE¼ of Section 23, a distance of 2,642.69 feet; thence S01°33'36"W, a distance of 1,329.20 feet to the SE Corner of said N½ of the SE¼ of Section 23; thence N87°45'21"W, a distance of 2,642.69 feet to the Point of Beginning, said lands contained within the above described tract comprised of approximately 1,589,940 square-feet or 36.50 acres, more or less.

Subject to the following:

- 1. Easement to Fourche Island Drainage District No. 2, recorded in Deed Book 504, Page 437, records of Pulaski County, Arkansas.
- 2. Overflowing, submerging, and flooding rights, etc., of the United States of America, as set out in Civil Case #LR-67-C-131, and judgment in United States District Court recorded in Book 25, Page 54.
- 3. Warranty Easement Deed Number 201071381, recorded in the records of Pulaski County, Arkansas.

1 The lands consist of a total of 9,259,282 square-feet or 213 acres, more or less. 2 3 Together with all adjacent and abutting streets and rights-of-way. Section 2. Severability. In the event any title, section, paragraph, item, sentence, clause, phrase, or 4 5 word of this ordinance is declared or adjudged to be invalid or unconstitutional, such declaration or adjudication shall not affect the remaining portions of the ordinance which shall remain in full force and 6 7 effect as if the portion so declared or adjudged invalid or unconstitutional were not originally a part of the 8 ordinance. 9 Section 3. Repealer. All ordinances or resolutions of the City in conflict herewith are hereby 10 repealed to the extent of such conflict. 11 PASSED: January 17, 2012 12 ATTEST: 13 14 Susan Langlex, City Clerk 15 APPROVED AS TO LEGAL FORM: 16 17 18 19 20 // 21 // 22 // 23 // 24 // 25 // 26 // 27 // 28 // 29 // 30 // 31 // 32 //

33

34

35

//

//

//

