

ARKANSAS SECRETARY OF STATE

May 14, 2019

The Hon. Keri Teague Howard County Clerk 421 N. Main St. Nashville, AR 71852

Re: City of Nashville Annexation Ordinance 942

Dear Ms. Teague,

This letter acknowledges receipt and filing of the following notice of municipal boundary change by the Office of the Secretary of State.

Filing Type: Annexation pursuant to A.C.A. \$14-40-609 (annexation by 100% of the landowners)

Effective Date: 3/14/18

County: Howard City Ordinance: 942

County Court Order: CC-2017-1

City: Nashville

Dated: 3/30/17

Date Filed: 3/30/17

A file marked copy of the ordinance, court order and exhibits submitted to our Office are enclosed. By copy of this letter (and its enclosures), the Secretary of State hereby notifies the appropriate mapping authorities for Arkansas. Please retain these copies as official record of the filing of the municipal boundary change by the Arkansas Secretary of State.

If you have any questions or concerns regarding this filing, please contact our office at 501-682-3478.

Sincerely

Elections Division

Room 26 501-682-3478

cc: Arkansas Geographic Information Systems Office (w/encl)

Arkansas Department of Transportation Mapping Department (w/encl)

Department of Finance and Administration (w/encl)

Arkansas Public Service Commission (w/encl)

Arkansas Economic Development Institute (w/encl)

The Honorable Billy Ray Jones, Mayor of Nashville (w/encl)



Arkansas Secretary of State John Thurston Arkansas Secretary of State, 500 Woodlane Ave, Little Rock, AR 72201-1094

Municipal Boundary Change Checklist

Act 655 of 2017 and A.C.A. §14-40-103

ACC 000 01 2017 6	11d A.C.A. 914-40-103
county: Howard	
City Ordinance/Resolution No: 942	_Date approved: Macl 30,2017
County Court Case No: 2017 - 1	Date Order Filed: March 30, 2017
Type: ANNI XO + 50 Tha (Chopse from the list of Arkans:	City of a Shielle Howard Co. as Code Sections (located on the back)
Date Change Effective: 3 14 2018 Set by: 6M (Required by Act 655 of 2017)	Iunicipal Ordinance O Emergency Clause O Court O Default
For Circuit Court Challenge: Date Order Filed:	OUpheldO Overturned O Other (attach explanation
Please indicate which ward(s) the territory will be ass	signed to:
Initiating party:	(See A.C.A § 14-40-203)
O All Landowners O Majority Landowners O Mun	nicipal Governing Body OState OOther
Supporting Documentation attached (check all that appl	<i>'y)</i> :
File marked copy of City Ordinance/Resolution (req	juired)
☑ File marked copy of County Court Order or certified	d annexation election results (required except for A.C.A. §14-40-501)
Copy of Arkansas GIS approved printed map and of	ertification letter (required)
Proof of Publication for all Legal Notices (include He	aring, Election, and City Ordinance/Resolution notices)
File marked copy of Petition Part (if applicable)	
File marked copy of Complaint and final Circuit Cou	rt Order (Court Challenge only)
Municipal Contact:	
Name: Waler Woodpub	Title: City Clark
Street Address: Hale ORHE M	
city: Nashwille, ac	St:Zip code:
	r page to the supporting document set and submit to the County Clerk's Office tive Date as required by Act 655 of 2017
County Official:	
Signature: ()	Title: County Clark
Date: 5 9 2019	
	narked copy of municipal boundary change documents within 30 days of receipt dary Filing, 500 Woodlane Ave Suite 256, Little Rock, AR 72201-1094
Office of the Arkansas Secretary of State use only	
Received by:	

Municipal Annexation, Detachment, and Incorporation Reference

Annexation of Territories Contiguous to County Seat A.C.A §14-40-201

Annexation of Territories in another Judicial District (multiple county seats) A.C.A. §14-40-202

Annexation of City Park or Airport (automatic) A.C.A §14-40-204

Annexation of building on boundary of two municipalities (written notice) A.C.A. §14-40-207

Annexation by Election (contiguous land) A.C.A. §14-40-302

Annexation of land in adjoining County A.C.A §14-40-401

Annexation of surrounded unincorporated area (island/doughnut holes) by ordinance A.C.A. §14-40-501

Annexation by Petition of majority of Landowners A.C.A. §14-40-602

Annexation by Petition of all Landowners A.C.A §14-40-609

Consolidation of two municipalities by Election A.C.A §14-40-1201

Annexation with Detachment from another municipality at landowner request A.C.A §14-40-2001

Annexation with Detachment from adjoining city at city request A.C.A §14-40-2101

Detachment of Land annexed by petition under §14-40-601 A.C.A §14-40-608

Detachment of municipal lands back to County by election A.C.A. §14-40-1801

Detachment of unsuitable land by municipal resolution A.C.A §14-40-1901

Incorporation by direct petition of landowners A.C.A §14-38-101

Incorporation by petition for special election A.C.A §14-38-115

Surrender of Charter (Disincorporation) by second class city A.C.A §14-39-101

IN THE COUNTY COURT OF HOWARD COUNTY, ARKANSAS

THE POPULATION OF THE POPULATI

IN THE MATTER OF A
PROPOSED ANNEXATION TO
THE CITY OF NASHVILLE,
HOWARD COUNTY, ARKANSAS

CIVIL 2017-1

AMENDED ORDER

Now on this date, comes on for hearing the Motion to Modify, Amend, or Vacate filed by the City of Nashville, Arkansas. Based thereupon, the Court finds as follows:

I.

That on July 12 2017, this Court entered an Ordered entitled "Order on Petition to Annex" (hereinafter "July 12, 2017 Order". That the purpose of said July 12, 2017 Order was to annex certain real property owned by Jose A. Cruz and Rosa M. Cruz. That after completion of the July 12, 2017 Order, it was determined that the legal description used in aforesaid Order used to describe the real property owned by Jose A. Cruz and Rosa M. Cruz, contained an error. Therefore, the City of Nashville, Arkansas, filed a Motion to Modify, Amend, or Vacate, changing only the corrected legal description, but otherwise fulfilling the purposes of the July 12, 2017 Order, that Motion is GRANTED, and this Amended Order shall replace the July 12, 2017 Order.

Jose A. Cruz and Rosa M. Cruz are the owners in fee simple of the following described tracts of land, to wit:

Part of the NE ¼ of the SE ¼ described as follows:

Commencing at the Northeast corner of said NE ¼ of SE ¼, thence Run West 420 feet, thence South 300 feet to the SE corner of Block 3 of Spencer's Addition to Town of Nashville, Arkansas, for the point of Beginning; Thence West 300 feet, thence South 300 feet, thence East 150 Feet, thence North 50 feet, thence East 150 feet, thence North 250 feet to Point of beginning, containing 1.9 acres, more or less;

LESS AND EXCEPT, That part thereof taken for street purposes by County Court of Howard County No. C-99 1.

All in Section 35, Township 9 South, Range 27 West, Howard County, Arkansas.

Ш.


Accordingly, this Order amends the prior order of this Court substituting the legal description contained herein, in Section II, as the correct legal description referred unto and referenced in this Court's prior Order in all sections therein for purposes of the annexation thereof.

IT IS THEREFORE, BY THE COURT CONSIDERED, ORDERED AND ADJDUGED, that the real property described is hereby annexed to the City of Nashville, Arkansas.

NUNC PRO TUNC to July 12, 2017.

Howard County Judge

IN THE COUNTY COURT OF HOWARD COUNTY, ARKANSAS



IN THE MATTER OF A
PROPOSED ANNEXATION TO
THE CITY OF NASHVILLE,
HOWARD COUNTY, ARKANSAS

CIVIL 2017-1

MOTION TO CORRECT

Comes now the City of Nashville and states:

Ĭ.

An Order was entered on July 12, 2017. Said Order contained within it a clerical error, to wit: the legal description was determined to be wrong.

II.

The corrected legal desciption is as follows:

Part of the NE ¼ of the SE ¼ described as follows:

Commencing at the Northeast corner of said NE ¼ of SE ¼, thence Run West 420 feet, thence South 300 feet to the SE corner of Block 3 of Spencer's Addition to Town of Nashville, Arkansas, for the point of Beginning; Thence West 300 feet, thence South 300 feet, thence East 150 Feet, thence North 50 feet, thence East 150 feet, thence North 250 feet to Point of beginning, containing 1.9 acres, more or less;

LESS AND EXCEPT, That part thereof taken for street purposes by County Court of Howard County No. C-99 1.

All in Section 35, Township 9 South, Range 27 West, Howard County, Arkansas.

III.

A new Order should be substituted with the corrected legal description.

WHEREFORE, City of Nashville prays this Court enter a corrected Order.

CITY OF MASHYLLE, ARKANSAS

BY:

Aaron R Brasel, ABN 2009138 Post Office Box 813 Nashville, AR 71852

(870) 845-4100 - Telephone

Fart of the NE1/4 of the SE1/4, described as follows:

Beginning 400 feet South of the NE corner of said NE1/4 of SE1/4, thence run West 380 feet, thence South 50 feet, thence East 380 feet, thence North 50 feet to the point of beginning;

ALSO, Commencing at Northeast corner of said NEI/4 of SEI/4, thence run West 420 feet, thence South 300 feet to SE corner of Block 3 of Spencer's Addition to town of Nashville, Arkansas, for the point of beginning; Thence West 300 feet, thence South 300 feet, thence East 150 feet, thence North 50 feet, thence East 150 feet, thence North 250 feet to point of beginning, containing 1.9 acres, more or less;

AND, Commencing at Northeast corner of said NE1/4 of SE1/4, thence run West 420 feet, thence South 600 feet to the point of beginning; thence West 150 feet, thence South 150 feet, thence East 150 feet, thence North 150 feet to the point of beginning, containing 0.51 acre, more or less; ALL in Section 35, Towship 9 South, Range 27 West, and containing in the aggregate 2.84 acres, more or less, in Howard County, Arkansas.

of Howard County No. C-99-1. All in Section 35, Township a South, Range 27 West, Howard County, Arkansas.

CERTIFICATE OF RECORD

COUNTY OF HOWARD STATE OF ARKANSAS SS.

I KAY MACI JIRK (Circuit Clerk, for the County eforeseid, do hereb	y certify that the annex	ted and foregoing instrument of t	writing was file
for record in may office on the	7 7 7777 day of	JULY	A.D. 20 <u>00</u>	
# 8 = 25 o'clock	A M., and the same is now	duly recorded, with the	schnowledgment and certificate	a thereon, in
"Record Book" 379 la witness whereof I h	. Page 314-316 ave hereunto set my hand and affixed the seal o	of said count this	LTH day of JULY 20	o <u>00</u> .
		XAY I	CICCLURE Circuit Clerk	
(Scal)	By	_Xa	Hind	D.C.

WARRANTY DEED, PAGE 2

ACKNOWLEDGMENT

State of Arkansas County of Howard

On this day personally appeared before me Don Tollett, known to me to be the person whose name is subscribed to the foregoing warranty deed, and acknowledged that he executed the same for the consideration and purposes therein contained.

_, 2000. WITNESS my hand and official scal this 6th day of July Sharay Notary Public OFFICIA SEAL SMERAYE COX MONATY FUBLIG - ARKANSAS MONARTI COUNTY V Commission Expires 7-26 2004 My Commission Expires: 07-26-2004

I CERTIFY UNDER PENALTY OF FALSE SWEARING THAT THE LEGALLY CORRECT AMOUNT OF DOCUMENTARY STAMPS HAVE BEEN PLACED ON THIS INSTRUMENT



May 14, 2019

Mr. Rustin Jackson Arkansas Secretary of State Administrative Rules and Annexations – Elections Division

RE: City of Nashville Annexation Coordination Requirement

Mr. Jackson,

Thank you for coordinating with our office as you seek to file Amended Nashville Annexation Ordinance 942, County Case Number 2017-1 located in Section 35, Township 9 South, Range 27 West. Our office has confirmed with the City that the attached legal description and map correctly represent their intent for this annexation. This letter represents confirmation that you have properly coordinated with our office (Arkansas GIS Office) as specified in § 14-40-101 (Act 914 of 2015) of the 90th General Assembly.

Our office will wait completion of any additional steps necessary for the proposed boundary change, which normally comes from the Arkansas Secretary of State Elections Division after any appropriate filing by your County Clerk.

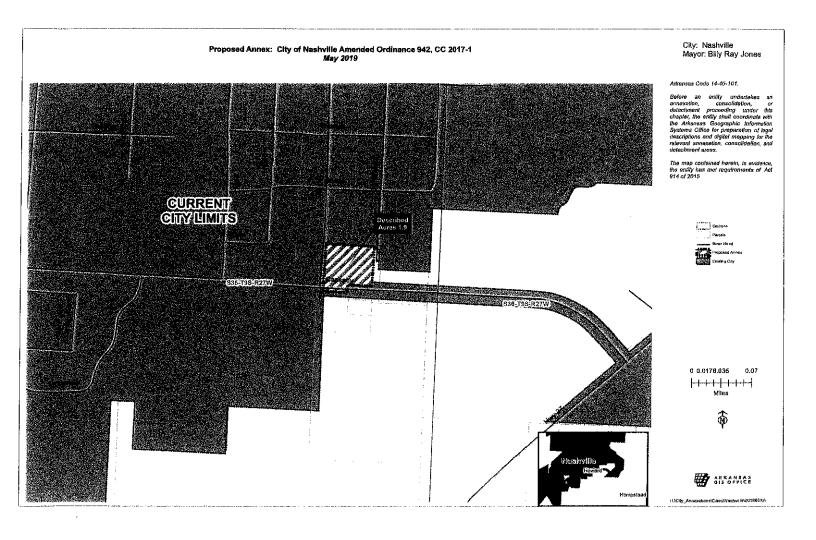
Thank you,

Jennifer Wheeler, GIS Analyst

/jjw

Attachments: GIS Office Map of Proposed Annexation Legal Description Secretary of State Municipal Change Checklist

H:\City_Annexations\Cities\Nashville\20180315\Doc\20190514_Nashville_Annexation_Coordination_Letter.docx



Part of the NE ¼ of the SE ¼ described as follows:

Commencing at the Northeast corner of said NE ¼ of SE ¼, thence Run West 420 feet, thence South 300 feet to the SE corner of Block 3 of Spencer's Addition to Town of Nashville, Arkansas, for the point of Beginning; Thence West 300 feet, thence South 300 feet, thence East 150 Feet, thence North 50 feet, thence East 150 feet, thence North 250 feet to Point of beginning, containing 1.9 acres, more or less;



ORDINANCE NO. 942

AN ORDINANCE ACCEPTING THE ANNEXATION OF CERTAIN LANDS INTO THE CITY LIMITS OF NASHVILLE, HOWARD COUNTY, ARKANSAS.

WHEREAS, the Petition was properly made to the County Court of Howard County, Arkansas, by the City of Nashville, Arkansas, Jose A. Cruz and Rosa M. Cruz, along with the Mayor of the City of Nashville, asking for annexation of certain lands into the City, and:

WHEREAS, after due notice was given a hearing was held by the County Court on the said Petition on the 12th day of July, 2017, at 11:00 a.m., and:

WHEREAS, there were no objections made to the said annexation and no legal challenges made within thirty (30) days after the Order of the County Court, now:

THEREFORE, BE IT HEREBY ORDAINED BY THE CITY OF NASHVILLE:

SECTION 1: The following described real property should be and is hereby annexed by the City of Nashville, to-wit:

Part of the NE ¼ of the SE ¼ described as follows:

Beginning 400 feet South of the NE corner of said NE ¼ of SE ¼, thence run West 380 feet, thence South 50 feet, thence East 380 feet, thence North 50 feet to the point of beginning:

Also, Commencing at Northeast corner of said NE ¼ of SE ¼, thence run West 420 feet, thence South 300 feet to SE corner of Block 3 of Spencer's Addition to Town of Nashville, Arkansas, for the point of beginning; Thence West 300 feet, thence South 300 feet, thence East 150 feet, thence North 50 feet, thence East 150 feet, thence North 250 feet to point of beginning, containing 1.9 acres, more or less;

AND, Commencing at Northeast corner of said NE ¼ of SE ¼, thence run West 420 feet, thence South 600 feet to the point of beginning; thence West 150 feet, thence South 150 feet, thence East 150 feet, thence North 150 feet to the point of beginning, containing 0.51 acre, more or less; ALL in Section 35, Township 9 South, Range 27 West, and containing in the aggregate 2.84 acres, more or less, in Howard County, Arkansas.

SECTION 2: The said real property is to be zoned as ______.

SECTION 3: This Ordinance shall be in full force and effect from and after its

passage.

Passed this 22nd day of August, 2017.

Billy Ray Jones, MAYOR

ATTEST:

Mary Woodruff, CITY CLERK

Public hearing on the Petition is set for the 12 day of 2017, at 100 in the Howard County Circuit Court Room, located in the Courthouse on Main Street, Nashville, Howard County, Arkansas.

COUNTY JUDGE KEVIN SMITH

Kevin Smith, Howard County Judge

HUBLIC NOTICE

IN THE COUNTY COURT OF HOWARD COUNTY, ARKANSAS CIVIL DIVISION

IN THE MATTER OF A PROPOSED ANNEXATION TO THE CITY OF NASHVILLE, HOWARD COUNTY, ARKANSAS

___ - CIVIL 2017 - 1

NOTICE OF HEARING

All interested parties are hereby notified that a Petition to Annex the below described real property has been filed by the City of Nashville, Arkansas, by and through its Mayor, Billy Ray Jones, and by Jose A. Cruz and Rosa M. Cruz, to-wit:

Part of the NE 1/4 of the SE 1/4 described as

follows:

Beginning 400 feet South of the NE corner of said NE 1/4 of SE 1/4, thence run West 380 feet, thence South 50 feet, thence East 380 feet, thence

North 50 feet to the point of beginning;

Also, Commencing at Northeast corner of said NE 1/4 of SE 1/4, thence run West 420 feet, thence South 300 feet to SE corner of Block 3 of Spencer's Addition to Town of Nashville, Arkansas, for the point of beginning; Thence West 300 feet, thence South 300 feet, thence East 150 feet, thence North 50 feet, thence East 150 feet, thence North 250 feet to point of beginning, containing 1.9 acres, more or less;

AND, Commencing at Northeast corner of said NE 1/4 of SE 1/4, thence run West 420 feet, thence South 600 feet to the point of beginning; thence West 150 feet, thence South 150 feet, thence East 150 feet, thence North 150 feet to the point of beginning, containing 0.51 acres, more or less; ALL in Section 35, Township 9 South, Range 27 West, and containing in the aggregate 2.84 acres, more or less, in Howard County, Arkansas.

LESS AND EXCEPT, That part thereof taken for street purposes by County Court of Howard

County No. C-99-1.

Public hearing on the Petition is set for the 12 day f July, 2017, at 11:00 in the Howard County Circuit ourt Room, located in the Courthouse on Main treet, Nashville, Howard County, Arkansas.

evin Smith, Howard County Judge 3C:51-1)

PROOF OF **PUBLICATION**

In the Nashville News-Leader

Propate Division Howard Co., AR Nashville, AR 71852 I, Louis F. Graves III, do solemnly swear that I am the co-publisher of the Nashville New-Leader, a newspaper published weekly at Nashville, Howard County, Arkansas, and that said newspaper, published in said county, has a bonafide circulation, and that the notice attached hereto was published in said newspaper for consecutive issues

JUL 12 2017

as follows

1st Pub

4th Pub

Publisher

State of Arkansas County of Howard

Subscribed and sworn to before me this

Notary Public

My commission expires

Publication cost

PAM MCANELLY

Notary Public - Arkansas Sevier County Commission #12403418 My Gammission Exp. 4/01/2025

IN THE COUNTY COURT OF HOWARD COUNTY, ARKANSAS

IN THE MATTER OF A PROPOSED ANNEXATION TO THE CITY OF NASHVILLE, HOWARD COUNTY, ARKANSAS

CIVIL 2017 - 1

ORDER ON PETITION TO ANNEX

Now on this 12th day of July, 2017, comes on for hearing the Petition to Annex filed herein by Billy Ray Jones, as Mayor of the City of Nashville, and Jose A. Cruz and his wife, Rosa M. Cruz, and the Court finds the following:

I.

Jose A. Cruz and Rosa M. Cruz are the owners in fee simple of the following described tracts of land, to-wit:

Part of the NE ¼ of the SE ¼ described as follows:

Beginning 400 feet South of the NE corner of said NE ¼ of SE ¼, thence run West 380 feet, thence South 50 feet, thence East 380 feet, thence North 50 feet to the point of beginning;

Also, Commencing at Northeast corner of said NE ¼ of SE ¼, thence run West 420 feet, thence South 300 feet to SE corner of Block 3 of Spencer's Addition to Town of Nashville, Arkansas, for the point of beginning; Thence West 300 feet, thence South 300 feet, thence East 150 feet, thence North 50 feet, thence East 150 feet, thence North 250 feet to point of beginning, containing 1.9 acres, more or less;

AND, Commencing at Northeast corner of said NE ¼ of SE ¼, thence run West 420 feet, thence South 600 feet to the point of beginning; thence West 150 feet, thence South 150 feet, thence East 150 feet, thence North 150 feet to the point of beginning, containing 0.51 acre, more or less; ALL in Section 35, Township 9 South, Range 27 West, and containing in the aggregate 2.84 acres, more or less, in Howard County, Arkansas.

The described tract of land is wholly owned by the Co-Petitioners, Jose A. Cruz and Rosa M. Cruz. The Co-Petitioners, Jose A. Cruz and Rosa M. Cruz, own apartments within the city limits of Nashville, Howard County, Arkansas, which are located adjacent to the land described herein, which is found to be accurate. The Co-Petitioners, Jose A. Cruz and Rosa M. Cruz, have built and constructed upon the land in question apartments compatible to the apartments that are located upon the adjacent land that is within the city limits. It is the intent of the Petitioners to annex these new apartments within the city limits of Nashville, Howard County, Arkansas.

TTT

Notice of the time and place of the hearing was given in accordance with the provisions of Arkansas Code Annotated 14-40-602.

ſV.

No objections to the annexation were raised at the public hearing, and the prayer of the Petitioners is right and proper.

IT IS THEREFORE, BY THE COURT CONSIDERED, ORDERED AND ADJUDGED, that the Petition to Annex the above described real property to the City of Nashville, Arkansas, should be and is hereby approved and granted and the property annexed to the City of Nashville, Arkansas. If no proceedings are commenced in Circuit Court to prevent the annexation within thirty (30) days of this Order, then these proceedings shall be confirmed by operation of law in accordance with Arkansas Code Annotated Section 14-40-605.

Kevin Smith Howard County Judge



IN THE COUNTY COURT OF HOWARD COUNTY, ARKANSAS

IN THE MATTER OF A PROPOSED ANNEXATION TO THE CITY OF NASHVILLE, HOWARD COUNTY, ARKANSAS

		4	
 CIVIL	2017 -	- \	L.

PETITION TO ANNEX

COMES now the Petitioners, Billy Ray Jones, as Mayor of the City of Nashville, and Jose A. Cruz and his wife, Rosa M. Cruz, and for their Petition to Annex, states:

I.

Jose A. Cruz and Rosa M. Cruz are the owners in fee simple of the following described tracts of land, to-wit:

Part of the NE ¼ of the SE ¼ described as follows:

Beginning 400 feet South of the NE corner of said NE ¼ of SE ¼, thence run West 380 feet, thence South 50 feet, thence East 380 feet, thence North 50 feet to the point of beginning;

Also, Commencing at Northeast corner of said NE ¼ of SE ¼, thence run West 420 feet, thence South 300 feet to SE corner of Block 3 of Spencer's Addition to Town of Nashville, Arkansas, for the point of beginning; Thence West 300 feet, thence South 300 feet, thence East 150 feet, thence North 50 feet, thence East 150 feet, thence North 250 feet to point of beginning, containing 1.9 acres, more or less;

AND, Commencing at Northeast corner of said NE ¼ of SE ¼, thence run West 420 feet, thence South 600 feet to the point of beginning; thence West 150 feet, thence South 150 feet, thence East 150 feet, thence North 150 feet to the point of beginning, containing 0.51 acre, more or less; ALL in Section 35, Township 9 South, Range 27 West, and containing in the aggregate 2.84 acres, more or less, in Howard County, Arkansas.

The described tract of land is wholly owned by the Co-Petitioners, Jose A. Cruz and Rosa M. Cruz. The Co-Petitioners, Jose A. Cruz and Rosa M. Cruz, own apartments within the city limits of Nashville, Howard County, Arkansas, which are located adjacent to the land described herein. The Co-Petitioners, Jose A. Cruz and Rosa M. Cruz, have built and constructed upon the land in question apartments compatible to the apartments that are located upon the adjacent land that is within the city limits. It is the intent of the Petitioners to annex these new apartments within the city limits of Nashville, Howard County, Arkansas.

III.

Attorney, Bryan L. Chesshir, is authorized to act on behalf of the Petitioners.

IV.

A hearing on this matter should be set not less than thirty (30) days from the filing hereof, and Petitioners will provide Notice in accordance with Arkansas Code Annotated Section 14-40-602.

WHEREFORE, premises considered, Petitioners request that a hearing be set on its Petition to Annex, that the said real property in question as specified herein be annexed into and made a part of the City of Nashville, Howard County, Arkansas, and for all other just and proper relief requested herein.

BRYAN L. CHESSHIR Attorney at Law 122 West Bishop P. O. Box 158 Nashville, Arkansas 71852 (870) 451 – 9332

Bryan L. Chesshir

Attorney for Petitioners

VERIFICATION

State of Arkansas)	
County of Howard)	
	z, state upon their oath that the statements bleading are true and correct to the best of hi
Jose A. Cruz	Rosa M. Cruz
Subscribed and sworn to before	e me this <u>19-</u> day of <u>Natch</u> , 2017
	Notary Public
My Commission Expires:	9-1-2020
ARKANSAS ARKANSAS ARKANSAS ARKANSAS ARKANSAS ARKANSAS ARKANSAS ARKANSAS ARKANSAS ARKANSAS	





IN THE MATTER OF A PROPOSED		
ANNEXATION TO THE CITY OF		
NASHVILLE, HOWARD COUNTY,		
ARKANSAS	- CIVIL 2017 -	

NOTICE OF HEARING

All interested parties are hereby notified that a Petition to Annex the below described real property has been filed by the City of Nashville, Arkansas, by and through its Mayor, Billy Ray Jones, and by Jose A. Cruz and Rosa M. Cruz, to-wit:

Part of the NE ¼ of the SE ¼ described as follows:

۲,

Beginning 400 feet South of the NE corner of said NE ¼ of SE ¼, thence run West 380 feet, thence South 50 feet, thence East 380 feet, thence North 50 feet to the point of beginning;

Also, Commencing at Northeast corner of said NE ¼ of SE ¼, thence run West 420 feet, thence South 300 feet to SE corner of Block 3 of Spencer's Addition to Town of Nashville, Arkansas, for the point of beginning; Thence West 300 feet, thence South 300 feet, thence East 150 feet, thence North 50 feet, thence East 150 feet, thence North 250 feet to point of beginning, containing 1.9 acres, more or less;

AND, Commencing at Northeast corner of said NE ¼ of SE ¼, thence run West 420 feet, thence South 600 feet to the point of beginning; thence West 150 feet, thence South 150 feet, thence East 150 feet, thence North 150 feet to the point of beginning, containing 0.51 acre, more or less; ALL in Section 35, Township 9 South, Range 27 West, and containing in the aggregate 2.84 acres, more or less, in Howard County, Arkansas.



March 16, 2018

Ms. Cynthia Fisher Special Projects Manager Arkansas Secretary of State Legal Division 500 Woodlane St, STE 256 Little Rock, AR 72201

RE: City of Nashville Annexation Coordination Requirement

Ms. Fisher,

Thank you for coordinating with our office as we seek to reconcile Nashville Annexation ordinance 942, County Case Number 2017-1. This letter represents confirmation that you have properly coordinated with our office (Arkansas GIS Office) as specified in § 14-40-101 (Act 914 of 2015) of the 90th General Assembly. Please note that during our coordination review, we were unable to determine that the provided legal description matches the intention of this annexation. As mapped, the annexation appears to include land that is not owned by the petitioner. The legal description also mentions land to be 'less & excepted' out referring to County Court of Howard County No C-99-1. We were not able to obtain a copy of C-99-1 which may have provided some clarity.

Also, based on the map included in the ordinance (on page 9 of this document), as well as another map of unknown source (on page 16 of this document), we are unable to clearly interpret the intent of this annexation as neither of the user provided maps appear to be similar to the legal description provided. Without a more clearly defined legal description or user map, we believe this annexation as described in the legal description would be opposed to the intent of the petitioner.

Our office will wait for clarification or notice from your office on how to best proceed.

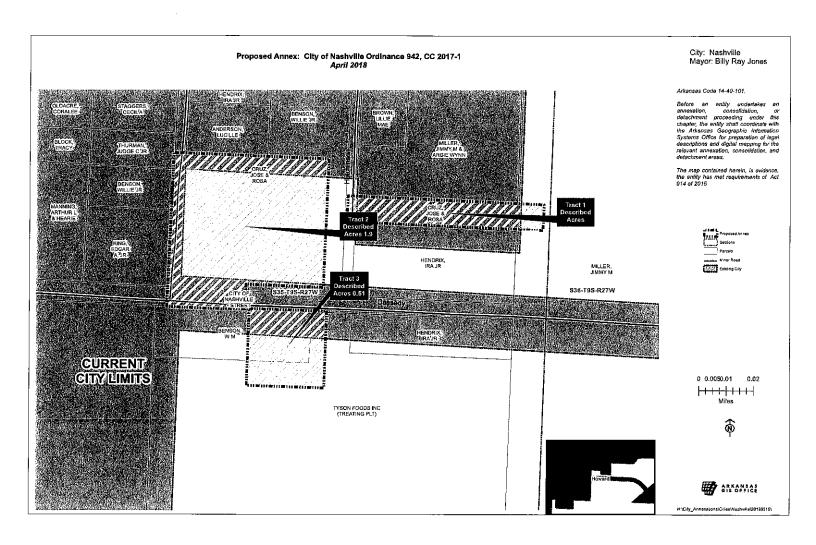
Thank you,

Jennifer Wheeler, GIS Analyst /jjw

Attachments:

GIS Office Map of Proposed Annexation Ordinance 942; County Court Case No: 942 Unknown user provided map (last page)

 $H:\City_Annexations\\\Cities\\\Nashville\\\ 20180315\\\Doc\\\ 20180316_Nashville_Annexation_Coordination_Letter.docx$





Arkansas Secretary of State

Mark Martin Arkansas Secretary of State, 500 Woodlane Ave, Little Rock, AR 72201-1094

Municipal Boundary Change Checklist

County: Howard City/Town: Nashwille
City Ordinance/Resolution No: 942 Date approved: March 30, 2017
County Court Case No: 2017 - 1 Date Order Filed: March 30, 2017
Type: ANNEXATION to the City of Nashalle, Mainard Cour. (Choose from the list of Arkansas Code-Sections located on the back)
Date Change Effective: Set by: Municipal Ordinance © Emergency Clause © Court © Default (Required by Act 655 of 2017)
For Circuit Court Challenge: Date Order Filed:OUpheldOoverturned Oother (attach explanation)
Initiating party:
OAll Landowners OMajority Landowners OMunicipal Governing Body OState OOther
Supporting Documentation attached (check all that apply):
File marked copy of City Ordinance/Resolution (required) File marked copy of County Court Order (required except for island annexation and annexation approved by election) Copy of Arkansas GIS approved printed map and certification letter (required) Proof of Publication for all Legal Notices (include Hearing, Election, and City Ordinance/Resolution notices) File marked copy of Petition Part or File marked copy of the certified special election results (if applicable) File marked copy of Complaint and final Circuit Court Order (Court Challenge only) Municipal Contact: Name: Title: Ti
City: St: Zip code: City Zip code: City: Zip code: Complete one form per ordinance/resolution, attach it as a cover page to the supporting document set and submit to the County Clerk's Office within 45 days of the Effective Date as required by Act 655 of 2017
Signature: Title: County Clock Date: 3/14/2018 Pursuant to Act 655 of 2017, County Officials must submit a file-marked copy of municipal boundary change documents within 30 days of receipt to: Arkansas Secretary of State, Attn: Municipal Boundary Filing, 500 Woodlane Ave Suite 256, Little Rock, AR 72201-1094 Office of the Arkansas Secretary of State use only
Received by:



IN THE COUNTY COURT OF HOWARD COUNTY, ARKANSAS

IN THE MATTER OF A PROPOSED ANNEXATION TO THE CITY OF NASHVILLE, HOWARD COUNTY, ARKANSAS

CIVIL 2017 - 1

ORDER ON PETITION TO ANNEX

Now on this 12th day of July, 2017, comes on for hearing the Petition to Annex filed herein by Billy Ray Jones, as Mayor of the City of Nashville, and Jose A. Cruz and his wife, Rosa M. Cruz, and the Court finds the following:

I.

Jose A. Cruz and Rosa M. Cruz are the owners in fee simple of the following described tracts of land, to-wit:

Part of the NE ¼ of the SE ¼ described as follows:

Beginning 400 feet South of the NE corner of said NE ¼ of SE ¼, thence run West 380 feet, thence South 50 feet, thence East 380 feet, thence North 50 feet to the point of beginning;

Also, Commencing at Northeast corner of said NE ¼ of SE ¼, thence run West 420 feet, thence South 300 feet to SE corner of Block 3 of Spencer's Addition to Town of Nashville, Arkansas, for the point of beginning; Thence West 300 feet, thence South 300 feet, thence East 150 feet, thence North 50 feet, thence East 150 feet, thence North 250 feet to point of beginning, containing 1.9 acres, more or less;

AND, Commencing at Northeast corner of said NE ¼ of SE ¼, thence run West 420 feet, thence South 600 feet to the point of beginning; thence West 150 feet, thence South 150 feet, thence East 150 feet, thence North 150 feet to the point of beginning, containing 0.51 acre, more or less; ALL in Section 35, Township 9 South, Range 27 West, and containing in the aggregate 2.84 acres, more or less, in Howard County, Arkansas.

The described tract of land is wholly owned by the Co-Petitioners, Jose A. Cruz and Rosa M. Cruz. The Co-Petitioners, Jose A. Cruz and Rosa M. Cruz, own apartments within the city limits of Nashville, Howard County, Arkansas, which are located adjacent to the land described herein, which is found to be accurate. The Co-Petitioners, Jose A. Cruz and Rosa M. Cruz, have built and constructed upon the land in question apartments compatible to the apartments that are located upon the adjacent land that is within the city limits. It is the intent of the Petitioners to annex these new apartments within the city limits of Nashville, Howard County, Arkansas.

Ш


Notice of the time and place of the hearing was given in accordance with the provisions of Arkansas Code Annotated 14-40-602.

IV.

No objections to the annexation were raised at the public hearing, and the prayer of the Petitioners is right and proper.

IT IS THEREFORE, BY THE COURT CONSIDERED, ORDERED AND ADJUDGED, that the Petition to Annex the above described real property to the City of Nashville, Arkansas, should be and is hereby approved and granted and the property annexed to the City of Nashville, Arkansas. If no proceedings are commenced in Circuit Court to prevent the annexation within thirty (30) days of this Order, then these proceedings shall be confirmed by operation of law in accordance with Arkansas Code Annotated Section 14-40-605.

Kevin Smith Howard County Judge



IN THE COUNTY COURT OF HOWARD COUNTY, ARKANS

IN THE MATTER OF A PROPOSED
ANNEXATION TO THE CITY OF
NASHVILLE, HOWARD COUNTY,
ARKANSAS - CIVIL 2017 -

PETITION TO ANNEX

COMES now the Petitioners, Billy Ray Jones, as Mayor of the City of Nashville, and Jose A. Cruz and his wife, Rosa M. Cruz, and for their Petition to Annex, states:

I.

Jose A. Cruz and Rosa M. Cruz are the owners in fee simple of the following described tracts of land, to-wit:

Part of the NE ¼ of the SE ¼ described as follows:

Beginning 400 feet South of the NE corner of said NE ¼ of SE ¼, thence run West 380 feet, thence South 50 feet, thence East 380 feet, thence North 50 feet to the point of beginning;

Also, Commencing at Northeast corner of said NE ¼ of SE ¼, thence run West 420 feet, thence South 300 feet to SE corner of Block 3 of Spencer's Addition to Town of Nashville, Arkansas, for the point of beginning; Thence West 300 feet, thence South 300 feet, thence East 150 feet, thence North 50 feet, thence East 150 feet, thence North 250 feet to point of beginning, containing 1.9 acres, more or less;

AND, Commencing at Northeast corner of said NE ¼ of SE ¼, thence run West 420 feet, thence South 600 feet to the point of beginning; thence West 150 feet, thence South 150 feet, thence East 150 feet, thence North 150 feet to the point of beginning, containing 0.51 acre, more or less; ALL in Section 35, Township 9 South, Range 27 West, and containing in the aggregate 2.84 acres, more or less, in Howard County, Arkansas.

The described tract of land is wholly owned by the Co-Petitioners, Jose A. Cruz and Rosa M. Cruz. The Co-Petitioners, Jose A. Cruz and Rosa M. Cruz, own apartments within the city limits of Nashville, Howard County, Arkansas, which are located adjacent to the land described herein. The Co-Petitioners, Jose A. Cruz and Rosa M. Cruz, have built and constructed upon the land in question apartments compatible to the apartments that are located upon the adjacent land that is within the city limits. It is the intent of the Petitioners to annex these new apartments within the city limits of Nashville, Howard County, Arkansas.

III.

Attorney, Bryan L. Chesshir, is authorized to act on behalf of the Petitioners.

IV.

A hearing on this matter should be set not less than thirty (30) days from the filing hereof, and Petitioners will provide Notice in accordance with Arkansas Code Annotated Section 14-40-602.

WHEREFORE, premises considered, Petitioners request that a hearing be set on its Petition to Annex, that the said real property in question as specified herein be annexed into and made a part of the City of Nashville, Howard County, Arkansas, and for all other just and proper relief requested herein.


BRYAN L. CHESSHIR Attorney at Law 122 West Bishop P. O. Box 158 Nashville, Arkansas 71852 (870) 451 – 9332

Bryan L. Chesshir

Attorney for Petitioners

VERIFICATION

State of Arkansas)	
County of Howard)	
Jose A. Cruz and Rosa M. contained in the above and forego knowledge and belief.	Cruz, state upon their oath that the statements oing pleading are true and correct to the best of his
Jane a Enly Jose A. Cruz	Rosa M. Cruz
Subscribed and sworn to b	efore me this 19th day of March, 2017.
	Notary Public 9-1-2020
My Commission Expires:	9-1-2020
ARKANSAS ARKANSAS OMARD COST EXPIRES 9	





IN THE MATTER OF A PROPOSED
ANNEXATION TO THE CITY OF
NASHVILLE, HOWARD COUNTY,
ARKANSAS - CIVIL 2017 -

* 3. W.

NOTICE OF HEARING

All interested parties are hereby notified that a Petition to Annex the below described real property has been filed by the City of Nashville, Arkansas, by and through its Mayor, Billy Ray Jones, and by Jose A. Cruz and Rosa M. Cruz, to-wit:

Part of the NE 1/4 of the SE 1/4 described as follows:

Beginning 400 feet South of the NE corner of said NE ¼ of SE ¼, thence run West 380 feet, thence South 50 feet, thence East 380 feet, thence North 50 feet to the point of beginning;

Also, Commencing at Northeast corner of said NE ¼ of SE ¼, thence run West 420 feet, thence South 300 feet to SE corner of Block 3 of Spencer's Addition to Town of Nashville, Arkansas, for the point of beginning; Thence West 300 feet, thence South 300 feet, thence East 150 feet, thence North 50 feet, thence East 150 feet, thence North 250 feet to point of beginning, containing 1.9 acres, more or less:

AND, Commencing at Northeast corner of said NE ¼ of SE ¼, thence run West 420 feet, thence South 600 feet to the point of beginning; thence West 150 feet, thence South 150 feet, thence East 150 feet, thence North 150 feet to the point of beginning, containing 0.51 acre, more or less; ALL in Section 35, Township 9 South, Range 27 West, and containing in the aggregate 2.84 acres, more or less, in Howard County, Arkansas.

Public hearing on the Petition is set for the 12 day of 2017, at 100 in the Howard County Circuit Court Room, located in the Courthouse on Main Street, Nashville, Howard County, Arkansas.

COUNTY JUDGE KEVIN SMITH

Kevin Smith, Howard County Judge



ORDINANCE NO. 942

AN ORDINANCE ACCEPTING THE ANNEXATION OF CERTAIN LANDS INTO THE CITY LIMITS OF NASHVILLE, HOWARD COUNTY, ARKANSAS.

WHEREAS, the Petition was properly made to the County Court of Howard County, Arkansas, by the City of Nashville, Arkansas, Jose A. Cruz and Rosa M. Cruz, along with the Mayor of the City of Nashville, asking for annexation of certain lands into the City, and:

WHEREAS, after due notice was given a hearing was held by the County Court on the said Petition on the 12th day of July, 2017, at 11:00 a.m., and:

WHEREAS, there were no objections made to the said annexation and no legal challenges made within thirty (30) days after the Order of the County Court, now:

THEREFORE, BE IT HEREBY ORDAINED BY THE CITY OF NASHVILLE:

SECTION 1: The following described real property should be and is hereby annexed by the City of Nashville, to-wit:

Part of the NE 1/4 of the SE 1/4 described as follows:

Beginning 400 feet South of the NE corner of said NE ¼ of SE ¼, thence run West 380 feet, thence South 50 feet, thence East 380 feet, thence North 50 feet to the point of beginning;

Also, Commencing at Northeast corner of said NE ¼ of SE ¼, thence run West 420 feet, thence South 300 feet to SE corner of Block 3 of Spencer's Addition to Town of Nashville, Arkansas, for the point of beginning; Thence West 300 feet, thence South 300 feet, thence East 150 feet, thence North 50 feet, thence East 150 feet, thence North 250 feet to point of beginning, containing 1.9 acres, more or less;

AND, Commencing at Northeast corner of said NE ¼ of SE ¼, thence run West 420 feet, thence South 600 feet to the point of beginning; thence West 150 feet, thence South 150 feet, thence East 150 feet, thence North 150 feet to the point of beginning, containing 0.51 acre, more or less; ALL in Section 35, Township 9 South, Range 27 West, and containing in the aggregate 2.84 acres, more or less, in Howard County, Arkansas.

SECTION 2: The said real property is to be zoned as R-3

SECTION 3: This Ordinance shall be in full force and effect from and after its passage.

Passed this 22nd day of August, 2017.

Billy Ray Jones, MAYOR

ATTEST:

Mary Woodruff, CITY CLERK

PUBLIC NOTICE

IN THE COUNTY COURT OF HOWARD COUNTY, ARKANSAS CIVIL DIVISION

IN THE MATTER OF A PROPOSED ANNEXATION TO THE CITY OF NASHVILLE, HOWARD COUNTY, ARKANSAS

___ - CIVIL 2017 - 1

NOTICE OF HEARING

All interested parties are hereby notified that a Petition to Annex the below described real property has been filed by the City of Nashville, Arkansas, by and through its Mayor, Billy Ray Jones, and by Jose A. Cruz and Rosa M. Cruz, to-wit:

Part of the NE 1/4 of the SE 1/4 described as follows:

Beginning 400 feet South of the NE corner of said NE 1/4 of SE 1/4, thence run West 380 feet, thence South 50 feet, thence East 380 feet, thence North 50 feet to the point of beginning;

Also, Commencing at Northeast corner of said NE 1/4 of SE 1/4, thence run West 420 feet, thence South 300 feet to SE corner of Block 3 of Spencer's Addition to Town of Nashville, Arkansas, for the point of beginning; Thence West 300 feet, thence South 300 feet, thence East 150 feet, thence North 50 feet, thence East 150 feet, thence North 250 feet to point of beginning, containing 1.9 acres, more or less;

AND, Commencing at Northeast corner of said NE 1/4 of SE 1/4, thence run West 420 feet, thence South 600 feet to the point of beginning; thence West 150 feet, thence South 150 feet, thence East 150 feet, thence North 150 feet to the point of beginning, containing 0.51 acres, more or less; ALL in Section 35, Township 9 South, Range 27 West, and containing in the aggregate 2.84 acres, more or less, in Howard County, Arkansas.

LESS AND EXCEPT, That part thereof taken for street purposes by County Court of Howard County No. C-99-1.

Public hearing on the Petition is set for the 12 day f July, 2017, at 11:00 in the Howard County Circuit ourt Room, located in the Courthouse on Main treet, Nashville, Howard County, Arkansas.

evin Smith, Howard County Judge 3C:51-1)

PROOF OF PUBLICATION

in the Nashville News-Leader Nashville, AR 71852

I, Louis F. Graves III, do solemnly swear that I am the co-publisher of the Nashville New-Leader, a newspaper published weekly at Nashville, Howard County, Arkansas, and that said newspaper, published in said county, has a bonafide circulation. and that the notice attached hereto was published in said newspaper

consecutive issues

FILED

JUL 12 2017

Circuit Court Probate Division

Howard Co., AR

as follows:

1st Pub

Publisher

State of Arkansas County of Howard

Subscribed and sworn to before me this

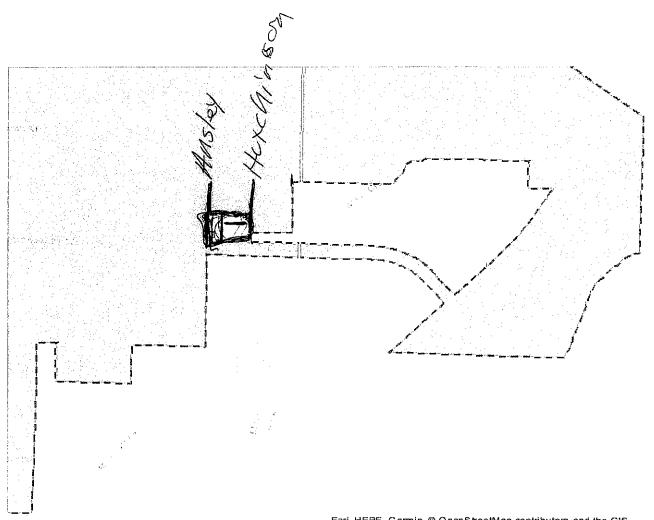
Notary Public

My commission expires

Publication cost

PAM MCANELLY Notary Public - Arkansas Sevier County Commission #12403418

My Gemmission Exp. 4/01/2025



Esri, HERE , Garmin, @ OpenStreetMap contributors, and the GIS $$_{\rm TOM}$$ user community

City: Nashville Proposed Annex: City of Nashville Amended Ordinance 942, CC 2017-1 Mayor: Billy Ray Jones May 2019 Arkansas Code 14-40-101. Before an entity undertakes an annexation, consolidation, detachment proceeding under this chapter, the entity shall coordinate with Thomas O the Arkansas Geographic Information Thomas Systems Office for preparation of legal descriptions and digital mapping for the relevant annexation, consolidation, and detachment areas. Front Hutchinson The map contained herein, is evidence, the entity has met requirements of Act 914 of 2015 Reece **CURRENT CITY LIMITS** Described Acres 1.9 Waite S35-T9S-R27W_ ₹BIII BII S36-T9S-R27W 0 0.017**5**.035 0.07 Unnamed Miles ARKANSAS GIS OFFICE Hempstead H:\City_Annexations\Cities\Nashville\20180315\