

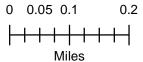
City: Paragould Mayor: Mike Gaskill

Arkansas Code 14-40-101.

Before an entity undertakes an annexation, consolidation, or detachment proceeding under this chapter, the entity shall coordinate with the Arkansas Geographic Information Systems Office for preparation of legal descriptions and digital mapping for the relevant annexation, consolidation, and detachment areas.

The map contained herein, is evidence, the entity has met requirements of Act 914 of 2015









ORDINANCE NO. 2000-8

ORDINANCE TO PROVIDE FOR THE CONFIRMATION OF ANNEXATION OF CERTAIN LANDS TO THE CITY OF PARAGOULD, ARKANSAS

WHEREAS, Redgie Jetton and Marilyn Jetton, being the sole owners of the real property hereinafter described, filed a petition in the County Court of Greene County, Arkansas, on January 4, 2000, seeking the annexation of said lands to the City of Paragould, Arkansas; and

WHEREAS, the lands hereinafter described are contiguous to properties which are located within the existing Paragould, Arkansas city limits; and

WHEREAS, pursuant to an order entered January 6, 2000, the County Court of Greene County, Arkansas, set January 24, 2000, at 10:00 a.m., as the time for the hearing of said petition for annexation; and

WHEREAS, the notice to the public of said application for annexation was published in the Paragould Daily Press on January 8, January 14 and January 21, 2000; and

WHEREAS, the County Court of Greene County, Arkansas, entered an order for annexation on January 24, 2000, annexing the lands hereinafter described to the City of Paragould, Arkansas; and

WHEREAS, no proceeding has been instituted in the Greene County, Arkansas Circuit Court seeking to prevent the annexation of said lands; and

WHEREAS, more than thirty days have expired since the entry of the order of annexation by the County Court of Greene County, Arkansas.

NOW, THEREFORE, BE IT ORDAINED by the City Council of the City of Paragould, Arkansas, that:

GOODWIN, MOORE, OLBERT & BROADAWAY ATTORNEYS AT LAW 1201 WEST COURT P.O. BOX 726 PARAGOULD. ARKANSAS 72451 TELEPHONE: (B70) 239-2225 TELECOPIER: (B70) 239-2210 Section I: The following described lands located in Greene

BY-

JAN 20 2004

CHARLIE DANIELS SECRETARY OF STATE 1

Further, the adoption of this ordinance does not waive any of the requirements for the development of subdivisions, streets, roads or utilities within the City of Paragould, Arkansas.

Section V: All ordinances and parts of ordinances in conflict herewith are hereby repealed.

PASSED AND APPROVED this 28th day of February, 2000.

CITY OF PARAGOULD By: Mayor

ATTEST: Clerk Wise, City Goldie

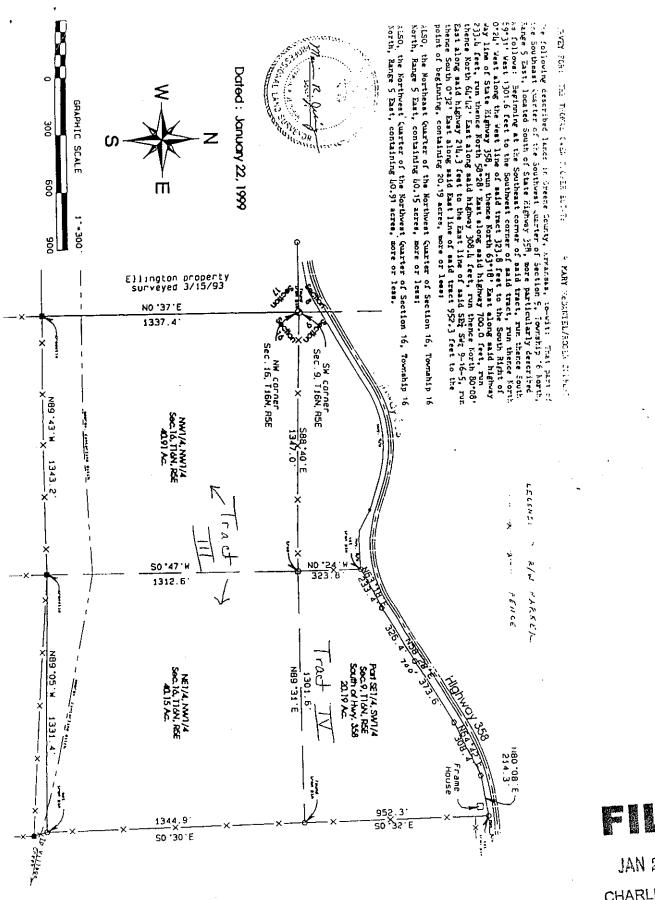
GOODWIN, MOORE, GOLBERT & BROADAWAY ATTORNEYS AT LAW 1201 WEST COURT P.O. BOX 720 PARAGOULD, ARKANSAS 72451 TELEPHONE: (H70) 239-2225 TELECOPIER: (h70) 239-2780

FILED JAN 20 2004

CHARLIE DANIELS SECRETARY OF STATE

BY-

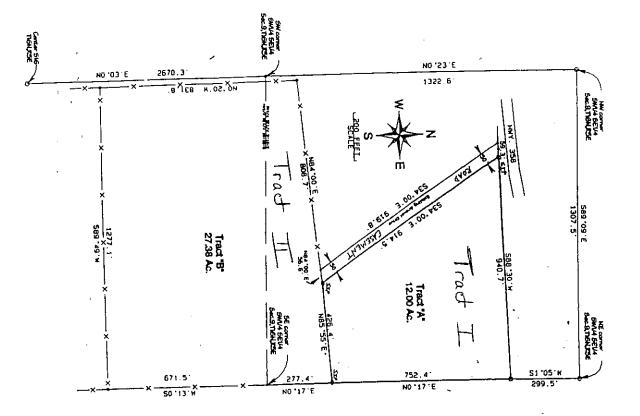
.



xhibit "B"

JAN 20 2004 CHARLIE DANIELS SECRETARY OF STATE


BY.



Survey for: Redgie Jetton OF:

S85*55'W 426.4 feet to the true point of beginning. run thence N34*00'W 914.5 feet run thence S88*30'W 59.3 feet, run thence S34*00'E 919.8 feet, run thence N84*00'E 50-foot Roadway Easement for ingress and egress described as follows: Beginning at the Southeast corner of said SWX SEX, run thence N0*17'E 277.4 feet, run thence the Southeast corner of said SWX SEX. thence S68'30'W 940.7 feet, run thence S34'00'E 914.5 feet, run thence N85'55'E East, described as follows: Beginning at the Southeast corner of said tract, run thence N0*17'E 277.4 feet to the true point of beginning, run thence N0*17'E 752.4 feet, run N0*17'E 277.4 feet to the true point of beginning. The following described lands in Greene County, Arkansas, to wit. That part of the Southwest Quarter of the Southeast Quarter of Section 9, Township 16 North, Range 5 426.4 feet to the true point of beginning, containing 12.0 acres, more or less, ALSO a 56.6 feet to the true point of beginning

run thence N84*00°E 808.7 feet, run thence N34*00°W 919.8 feet, run thence N88*30°E 59.3 feet, run thence S34*00°E 914.5 feet, run thence N85*55°E 426.4 feet, run thence S34*00°E 914.5 feet, run thence N85*55°E 426.4 feet, run thence S34*00°E 914.5 feet, run thence N85*55°E 426.4 feet, run thence S34*00°E 914.5 feet, run thence N85*55°E 426.4 feet, run thence S34*00°E 914.5 feet, run thence N34*00°W 919.8 feet, run thence S34*00°E 914.5 feet, run thence N34*00°W 919.8 feet, run thence S34*00°E 914.5 feet, run thence N34*00°W 919.8 feet, run thence S34*00°E 914.5 feet, run thence N34*00°W 919.8 feet, run thence S34*00°E 914.5 feet, run thence N34*00°W 919.8 feet, run thence S34*00°E 914.5 feet, run thence N34*00°W 919.8 feet, run thence S34*00°W 919.8 feet, run thence N34*00°W 919.8 feet, run thence S34*00°W 919.8 feet, run thence N34*00°W 919.8 feet, run thence S34*00°W 919.8 feet, run thence N34*00°W 919.8 feet, run thence S34*00°W 919.8 feet, run thence N34*00°W 919.8 feet, described as follows: Beginning at the Southeast comer of said SWX SEX. run thence Quarter of the Northeast Quarter of Section 16, Township 16 North, Range 5 East, 50*13'W 671.5 feet, run thence 589*49'W 1277.1 feet, run thence N0*20'W 831.8 feet Southwest Quarter of the Southeast Quarter of Section 9 and that part of the Northwest The following described lands in Greene County, Arkansas, to wit. That part of the



"A" Exhibit

IN THE COUNTY COURT OF GREENE COUNTY, ARKANSAS IN THE MATTER OF THE ANNEXATION OF CERTAIN LANDS TO THE CITY OF PARAGOULD, ARKANSAS 7000 - 17000 FFR - 10P = 39000 - 1

ORDER FOR ANNEXATION

On this 24th day of January, 2000, court being in session, there came on to be heard the petition of Redgie Jetton-and Marilyn Jetton seeking the annexation of certain lands located in Greene County, Arkansas, to the City of Paragould, Arkansas. Thereupon, the matter was presented to the court upon the verified petition as filed herein, testimony of the petitioners, statements of counsel for petitioners, and other things, facts and matters, from all of which the court does find that:

1. The petition of Redgie Jetton and Marilyn Jetton requesting the annexation of certain lands as described in their petition was filed in this court on January 4, 2000.

2. The court did, by its order of January 6, 2000, establish January 24, 2000, at 10:00 a.m., as the time and date for the hearing on said petition pursuant to A.C.A. \$14-40-602.

3. Notice to the public of the application for annexation was published in the Paragould Daily Press on January 8, on January 14 and on January 21, 2000, as required by A.C.A. §14-40-602.

4. The court has not been made aware of any opposition to the petition and no one appeared at the public hearing in opposition to the petition.

5. The lands hereinafter described adjoin the existing city limits of the City of Paragould, Arkansas, and are accurately described and set forth on the maps attached as Exhibits "A" and "B" to the petition filed herein on January 4, 2000.

JAN 20 2004

CHARLIE DANIELS SECRETARY OF STATE

BY-

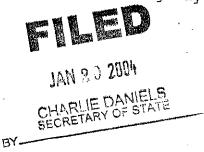
OODWIN, MOORE, SERT & BROADAWAY VITORNEYS AT LAW 1201 WEST COURT P.O. BOX 726 PARAGOULD, ARKANSAS 72451 TELEPHONE, (370) 230-2225 TELECOPIER, (370) 230-2780 6. The lands which petitioners request be annexed to the City of Paragould, Arkansas, are described as follows:

<u>Tract I</u>: That part of the Southwest Quarter of the Southeast Quarter of Section 9, Township 16 North, Range 5 East, described as follows: Beginning at the Southeast corner of said tract, run thence North 0 degrees 17 minutes East 277.4 feet to the true point of beginning, run thence North 0 degrees 17 minutes East 752.4 feet, run thence South 88 degrees 30 minutes West 940.7 feet, run thence South 34 degrees 00 minutes East 914.5 feet, run thence North 85 degrees 55 minutes East 426.4 feet to the true point of beginning, containing 12.0 acres, more or less, ALSO a 50foot roadway easement for ingress and egress described as follows: Beginning at the Southeast corner of Southwest Quarter of the Southeast Quarter, run thence North 0 degrees 17 minutes East 277.4 feet, run thence South 85 degrees 55 minutes West 426.4 feet to the true point of beginning, run thence North 34 degrees 00 minutes West 914.5 feet, run thence South 88 degrees 30 minutes West 59.3 feet, run thence South 34 degrees 00 minutes East 919.8 feet, run thence North 84 degrees 00 minutes East 56.6 feet to the true point of beginning.

<u>Tract II</u>: That part of the Southwest Quarter of the Southeast Quarter of Section 9, Township 16 North, Range 5 East, described as follows: Beginning at the Southeast corner of said Southwest Quarter of the Southeast Quarter and run thence North 0 degrees 17 minutes East 277.4 feet, run thence South 85 degrees 55 minutes West 426.4 feet, run thence South 84 degrees 0 minutes West 880.3 feet, more or less, to the west line of said Southwest Quarter of the Southeast Quarter, run thence South along and with the west line of said Southwest Quarter of the Southeast Quarter 164.5 feet, more or less, to the Southwest corner of said Southwest Quarter of the Southeast Quarter tract; run thence East along and with the south line of said Southwest Quarter of the Southeast Quarter to the Southeast corner of said tract, being the point of beginning.

<u>Tract III</u>: The North one-half of the Northwest Quarter of Section 16, Township 16 North, Range 5 East.

<u>Tract IV</u>: That part of the Southeast Quarter of the Southwest Quarter of Section 9, Township 16 North, Range 5 East, located south of the right of way for State Highway 358.



) WIN, MOORE, (T & BROADAWAY) (MEYS AT LAW WEST GOURT 0. 50X 726 ARAGOULD, ANSAS 7245; ELEPHONE; 1) 239-2225 (LECOPIES; 1) 239-2750 7. The court is satisfied that the allegations of the petitioners have been sustained by the proof presented to the court, that the requirements for signatures under A.C.A. \$14-40-601 have been complied with; that the limits of the territory to be annexed have been accurately described and an accurate map thereof has been made and filed with the petition; and that the prayer of the petitioners is right and proper.

IT IS, THEREFORE, BY THE COURT, CONSIDERED, ORDERED AND ADJUDGED that the petition of Redgie Jetton and Marilyn Jetton for annexation be and it hereby is granted; that the lands as hereinabove described are hereby annexed to the City of Paragould, Arkansas; and that upon the adoption of an ordinance by the City of Paragould, Arkansas City Council accepting the above described lands as part of the territory of the City of Paragould, Arkansas, a copy of said ordinance shall be recorded with the clerk of this court.

Jerr Shi**y**man, Judge

JAN 20 2004 CHARLIE DANIELS SECRETARY OF STATE

ODWIN, MOORE,
ERT & BROADAWAY
ITORNEYS AT LAW
201 WEST GOURT
F.O. BOX 786
PARAGOULD,
REANSAS 72451
TELEPBONE,
G70) 236-2285
TSLECOPIER:
670) 236-2780